

GROTTA ROMANELLI (SOUTHERN ITALY, APULIA): LEGACIES AND ISSUES IN EXCAVATING A KEY SITE FOR THE PLEISTOCENE OF THE MEDITERRANEAN

RAFFAELE SARDELLA^{1,4}, ILARIA MAZZINI², FRANCESCA GIUSTINI², BENIAMINO MECOZZI^{1,4}, MAURO BRILLI², DAWID ADAM IURINO^{1,4}, GIUSEPPE LEMBO³, BRUNELLA MUTTILLO³, MASSIMO MASSUSSI⁴, DARIO SIGARI⁵, SONIA TUCCI⁴ & MARIO VOLTAGGIO²

¹Dipartimento di Scienze della Terra, Sapienza Università di Roma, Piazzale A. Moro, 5 - 00185 Roma, Italy. PaleoFactory, Sapienza Università di Roma, Piazzale A. Moro, 5 - 00185 Roma, Italy. Email: raffaele.sardella@uniroma1.it; beniamino.mecozzi@uniroma1.it; dawid.iurino@uniroma1.it

²Istituto di Geologia Ambientale e Geoingegneria (IGAG), CNR, Area della Ricerca di Roma RM1, Via Salaria km 29,300, 00016 Monterotondo, Roma, Italy. Email: ilaria.mazzini@igag.cnr.it; francesca.giustini@igag.cnr.it; mauro.brilli@igag.cnr.it; mario.voltaggio@igag.cnr.it

³Dipartimento di Studi Umanistici, Sezione di Scienze Preistoriche e Antropologiche, Università degli Studi di Ferrara, LT, TekneHub, 44121 Ferrara, Italy. Email: giuseppe.lembo@unife.it, brunello.muttillo@gmail.com

⁴PaleoFactory, Sapienza Università di Roma, Piazzale A. Moro, 5 - 00185 Roma, Italy. E-mail: mmassussi@gmail.com; sonia_tucci@yahoo.it ⁵Erasmus Mundus Quaternary and Prehistory - Dipartimento di Studi Umanistici, Sezione di Scienze Preistoriche e Antropologiche, Università degli Studi di Ferrara, LT, TekneHub, 44121 Ferrara, Italy; Universitat Rovira I Virgili Institut de Paleoecologia Humana i Evolució Social (IPHES), C/ M. Domingo S/N Edifici W3, 43007 Tarragona, Catalunya-España. Email: sgrdra@unife.it

To cite this article: Sardella R., Mazzini I., Giustini F, Mecozzi B., Brilli M., Iurino D.A., Lembo G., Muttillo B., Massussi M., Sigari D., Tucci S. & Voltaggio M. (2018) - Grotta Romanelli (Southern Italy, Apulia): legacies and issues in excavating a key site for the Pleistocene of the Mediterranean. Rin. It. Paleontol. Strat., 124(2): 247-264.

Keywords: biochronology; Mousterian; MIS5; Middle-Late Pleistocene.

Abstract. Grotta Romanelli, located on the Adriatic coast of southern Apulia (Italy), is considered a key site for the Mediterranean Pleistocene for its archaeological and palaeontological contents. The site, discovered in 1874, was re-evaluated only in 1900, when P. E. Stasi realised that it contained the first evidence of the Palaeolithic in Italy. Starting in 1914, G.A. Blanc led a pioneering excavation campaign, for the first-time using scientific methods applied to systematic palaeontological and stratigraphical studies. Blanc proposed a stratigraphic framework for the cave. Different dating methods (C¹⁴ and U/Th) were used to temporally constrain the deposits. The extensive studies of the cave and its contents were mostly published in journals with limited distribution and access, until the end of the 1970s, when the site became forgotten. In 2015, with the permission of the authorities, a new excavation campaign began, led by a team from Sapienza University of Rome in collaboration with IGAG CNR and other research institutions. The research team had to deal with the consequences of more than 40 years of inactivity in the field and the combined effect of erosion and legal, as well as illegal, excavations. In this paper, we provide a database of all the information published during the first 70 years of excavations and highlight the outstanding problems and contradictions between the chronological and geomorphological evidence, the features of the faunal assemblages and the limestone artefacts.

Introduction

The Otranto-Santa Maria di Leuca Coast and Bosco di Tricase regional nature park (Apulia Italy) protects more than 50 km of coastline, punctuated by caves that open onto the steep coastline or are submerged beneath the present sea level. Numerous caves contain a remarkable archive of palaeontological, archaeological and palaeoclimatic data (Mastronuzzi et al. 2007). For instance, Zinzulusa Cave is a well-known geoheritage site and is visited

annually by approximately 100,000 people. Grotta Romanelli (GR), although considered of extreme importance for its archaeological and palaeontological content, is difficult to access, being isolated and located 7.4 m above sea level (asl). The cave is filled with thick deposits rich in fossil remains and artefacts. Ulderico Botti discovered the cave in 1874 and in 1900 P.E. Stasi realised its remarkable importance as the first evidence for the Palaeolithic in Italy. In 1914, G.A. Blanc started an excavation campaign, collecting and archiving archaeological and palaeontological material. The rich fossil assemblage and a wide variety of artefacts collected in the

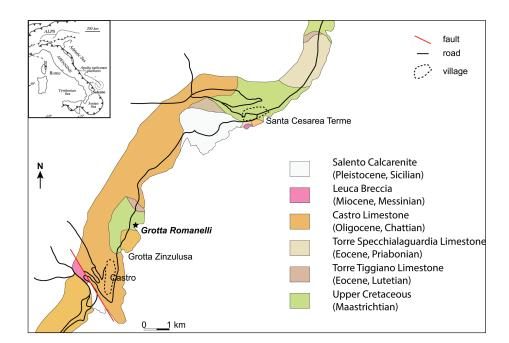


Fig. 1 - Geographical location of Grotta Romanelli and schematic geological map of the area (modified from Bosellini et al. 1999).

sediments of GR have been dispersed to different museums and institutions from the early stages of the excavations. These collections are the only available source of data for more recent studies (Piperno 1974; Cassoli et al. 1979; Di Stefano et al. 1992; Fabri 2003; Spinapolice 2008; Mussi & De Marco 2008; Sardella et al. 2014).

Despite decades of research, many issues need to be investigated and clarified regarding the age of the lower deposits due to the apparent contradiction between the supposed archaic nature of the Mousterian artefacts and the vertebrate fauna (Piperno 1974). In 2013, an analysis of the fossil carnivores from GR began (Sardella et al. 2014). In 2015, reopening of the excavations after more than 40 years broke the spell of inactivity in the field.

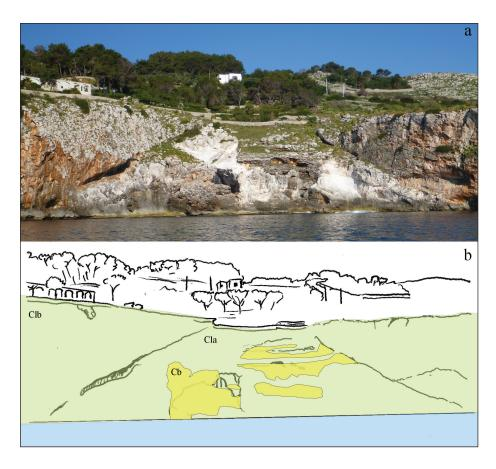
GEOLOGICAL SETTING

The Salentine peninsula (SP), the southeastern tip of Apulia, is a lowland area, part of the Apulia carbonate platform representing the southern Apennine foreland. It is mainly composed of Jurassic-Cretaceous limestones and dolostones capped by Neogene to Quaternary sediments stretching between the Adriatic and Ionian Seas (Fig. 1).

From the Late Cretaceous to the Early Pleistocene, the SP developed a horst and graben structure due to the microplates involved in the convergence of the Apenninic and Dinaric chains (Funiciello et al. 1991). Other major faults trend between NE-SW and NNE-SSW trends. Due to the predominance of outcrops of calcareous rocks, the morphology of the Salento Peninsula is characterised by karstic landforms. The last phase of development of karst features started in the Middle Pleistocene with the tectonic uplift of the Puglia region (Doglioni et al. 1994; Santaloia et al. 2016). These karstic processes have given rise to many caves, some located along the coastline. From S. Cesarea Terme to Tricase Porto, the caves open in the Castro Limestone (Upper Oligocene). An exception is the "stratigraphic window" (Bosellini et al. 1999) of the Romanelli Bay (Fig. 1) where the Ciolo Limestone (Upper Cretaceous) crops out along the coast and where GR opens at about 7.4 m asl (Fig. 2a). The Ciolo Limestone is a coarse bioclastic calcarenite-calcirudite; the bioclasts are fragments of rudists, corals, bryozoans, calcareous algae and large foraminifera, including orbitoids pointing to a late Maastrichtian age (Bosellini & Parente 1994). Along the southwestern part of the bay, the Torre Specchialaguardia Limestone (Priabonian, Upper Eocene, Parente 1994), representing a steep forereef slope onlapping on the rocky Cretaceous, and the Castro limestone (Chattian, Bosellini & Russo 1994), a fringing reef complex, are clinostratified above the Ciolo Limestone, which presents two different facies (Fig. 2b).

The Miocene to Quaternary (Calabrian) marine deposits crop out more inland with respect to the GR area (Bossio et al. 2005). Terra Rossa soils

Fig. 2 - The Grotta Romanelli bay: (a) panoramic photo of the bay (photo by Ilaria Mazzini); (b) geological sketch of the bay. The light green colour indicates the Cretaceous limestone (Late Senonian, Cl, Ciolo limestones of Fig. 1), the light-yellow colour indicates the Pleistocene-Holocene (?) calcareous breccia (Cb). The cave opens in matrix-supported limestones, with planktonic foraminifera and fine detrital grains (Cla). The facies change to bio-clastic limestones with rudists and orbitoids is shown by the clinostratification (Clb).



crop out extensively on coastal cliff tops and on inland limestone surfaces (Bossio et al. 2005). The term Terra Rossa indicates a kind of reddish clayey to silty-clayey material, which occurs above limestone and dolomite in the form of a discontinuous layer (Xiao et al. 2013); Terra Rossa soil is widespread in regions characterised by a Mediterranean climate and is particularly common in the Apulia region (Moresi & Mongelli 1988; Bellanca et al. 1996). Thick slope deposits made by coarse graviclastic breccia in a reddish matrix, or completely clast supported occur along the coast and are particularly thick along Romanelli Bay (Mastronuzzi et al. 2007) (Fig. 2b). Their formation has been related to cold-arid climatic conditions (Mastronuzzi et al. 2007). These deposits grade upwards to thinly laminated sands that have been correlated to those cropping out near Capo d'Otranto, where Helicidae have been collected and dated (AMS radiocarbon age 27.615±345 years BP [GX-18123-AMS], Mastronuzzi et al. 2007).

GEOMORPHOLOGICAL SETTING

The coastal slope between Otranto and Leuca is characterised by five abrasion platforms at about 50-60, 40, 15-20 and 8-10 m asl, respectively (Mastronuzzi et al. 2007). The submerged part of the coastal slope is interrupted by two platforms, at about 5 m and between 7 and 10 m below sea level, and by a wide plain stretching offshore below 20 m depth.

The lowermost surface is evident at GR as a platform at about 7.4 m asl. Lithophaga boreholes and a notch with algal incrustations occur on the northern part of the entrance wall at about 8-10 m asl (Blanc 1920). Blanc (1920) reported potholes on the terrace, in some of which he found remains of marine mollusks: Patella lusitanica Gmelin (= P. rustica Linnaeus); Conus mediterraneus Brugiere (= C. ventricosus Gmelin); Trochus umbilicaris Linnaeus (= Gibbula umbilicaris [Linnaeus]); Littorina neritoides (Linnaeus) (= *Melarhaphe neritoides* [Linnaeus]), pumices and pebbles, and referred these thin deposits to a coastal/beach environment related to the Tyrrhenian Stage (MIS5). This firmly constrained the whole sequence to the Late Pleistocene (Blanc 1920, 1928). Cosentino & Gliozzi (1992) supported this hypothesis and referred the terrace of GR to the last interglacial. Hearty and Dai Pra (1992) reported a Tyrrhenian sea level at 10m asl in this area. However, Mastronuzzi et al. (2007) proposed

	Stasi & Regalia (1901)		Blanc (1920)	Tagliacozzo (2000)					
Log	Faunal list	Layer	Faunal list	Layer	Faunal List				
	Equus asinus (=Equus hydruntinus), Bos primigenius, Ovis sp., Cervus elaphus, Cervus	A	Equus (Asinus) hydruntinus (=Equus hydruntinus). Bos taurus primigenius (=Bos primigenius). Cervus elaphus, Canis lupus, Vulpes vulpes, Meles taxus (=Meles meles), Lepus europaeus, Microtus arvalis, Pelasgius monachus (=Monachus monachus)	A	Equus hydruntinus. Bos primigenius, Cervus elaphus, Capreolus capreolus, Sus scrofa ferus, Canis lupus, Vulpes vulpes, Felis silvestris, Meles meles, Martes martes, Lepus europaeus, Erinaceus europaeus				
T.b.	dama (=Dama dama), Cervus capreolus (=Capreolus capreolus), Sus scrofa ferus, Canis lupus, Canis vulpes (=Vulpes vulpes), Canis familiaris, Ursus	В	Equus (Asinus) hydruntinus (=Equus hydruntinus), Bos taurus primigenius (=Bos primigenius), Cervus elaphus, Sus scrofa ferus, Canis lupus, Vulpes vulpes, Felis sylvestris, Meles taxus (=Meles meles), Lepus europaeus, Erinaceus europaeus, Microtus arvalis	В	Equus hydruntinus, Bos primigenius, Cervus elaphus, Capreolus capreolus, Sus scrofa ferus, Canis lupus, Vulpes vulpes, Lynx sp., Felis silvestris, Meles meles, Lepus europaeus, Erinaceus europaeus				
	sp., Hyaena crocuta spelaea (=Crocuta spelaea), Felis catus ferus (=Felis catus), Meles taxus (=Meles meles), Lepus timidus, Lepus cuniculus (=Oryctolagus	С	Equus (Asinus) hydruntinus (=Equus hydruntinus), Bos taurus primigenius (=Bos primigenius), Capra ibex, Cervus elaphus, Capreolus capreolus, Sus scrofa ferus, Canis lupus, Vulpes vulpes, Lynx lynx, Felis sylvestris, Martes martes, Lepus europaeus, Erinaceus europaeus, Eliomys quercinus	С	Equus hydruntinus, Bos primigenius, Cervus elaphus, Capreolus capreolus, Sus scrofa ferus, Canis lupus, Vulpes vulpes, Felis silvestris, Meles meles, Martes martes, Lepus europaeus, Erinaceus europaeus				
	cuniculus). Erinaceus europaeus, Lutra vulgaris (=Lutra lutra), Hypudaeus sp. (=Myodes sp.), Homo sapiens, Pelagius monachus (=Monachus monachus), Delphinidae	D	Equus (Asinus) hydruntinus (=Equus hydruntinus), Bos taurus primigenius (=Bos primigenius), Cervus elaphus, Capreolus capreolus, Sus scrofa ferus, Canis lupus, Vulpes vulpes, Hyaena crocuta spelaea (=Crocuta spelaea), Felis sylvestris, Meles taxus (=Meles meles), Lepus europaeus, Lutra lutra	D	Equus hydruntinus, Bos primigenius, Cervus elaphus, Capreolus capreolus, Sus scrofa ferus, Canis lupus, Vulpes vulpes, Felis silvestris, Meles meles, Lepus europaeus, Erinaceus europaeus				
	Deipninidae	Е	Equus (Asinus) hydruntinus (=Equus hydruntinus), Bos taurus primigenius (=Bos primigenius), Capra ibex, Cervus elaphus, Vulpes vulpes, Lepus europaeus	Е	Equus hydruntinus, Bos primigenius, Cervus elaphus, Capreolus capreolus, Canis lupus, Vulpes vulpes, Lynx sp., Felis silvestris, Meles meles, Lepus europaeus, Erinaceus europaeus				
		F	Capra ibex	F					
	Elephas antiquus (=Palaeoloxodon antiquus), Rhinoceros merckii (=Stephanorhinus kirchbergensis), Hippopotamus pentlandi, Bos primigenius, Cervus corsicanus (=C. elaphus corsicanus), Cervus	G	Elephas antiquus (=Palaeoloxodon antiquus), Rhinoceros merckii (=Stephanorhinus kirchbergensis), Hippopotamus amphibius, Phippopotamus pentlandi, Equus caballus (=Equus ferus), Bos taurus primigenius (=Bos primigenius), Cervus elaphus. C. elaphus corsicanus, Dama dama, Capreolus capreoulus, Hyaena crocuta spelaea (=Crocuta spelaea), Meles taxus (=Meles meles), Oryctolagus cuniculus, Lutra lutra, Microtus arvalis, Pelasgius monachus (=Monachus monachus)	G					
В.	dama (=Dama dama), Canis lupus, Canis vulpes, (=Vulpes	Н	Cervus elaphus corsicanus, Vulpes vulpes, Lepus europaeus, Oryctolagus cuniculus	Н					
	vulpes), Ursus sp., Hyaena sp., Felis catus ferus (=Felis catus), Lepus timidus, Lepus cuniculus (=Oryctolagus cuniculus), Erinaceus europaeus, Pelagius	I	Elephas sp. (=Palaeoloxodon sp.), Rhinoceros merckii (=Stephanorhinus kirchbergensis), Hippopotamus amphibius, Equus caballus (=Equus ferus), Bos taurus primigenius (=Bos primigenius), C. elaphus corsicanus, Dama dama, Capreolus capreoulus, Sus scrofa ferus, Canis aureus, Oryctolagus cuniculus, Erinaceus europaeus	I					
	monachus (=Monachus monachus)	K	Rhinoceros merckii (=Stephanorhinus kirchbergensis), Hippopotamus amphibius, Dama dama, Oryctolagus cuniculus	K					

Tab. 1 - List of the mammal fauna from the Grotta Romanelli deposits (modified from Stasi & Regalia 1901; Blanc 1920; Tagliacozzo 2000). Layer refers to the stratigraphic layers as reported in Fig. 3. T.b. = "terre brune". B.= "bolo" or "terre rosse".

a different model for the development of the coastal caves along the Otranto-Leuca coast, over the last 400 ka. They proposed a phase of uplift occurring during the Early Pleistocene and/or the early Middle Pleistocene that could explain the abrasion platforms seen along the Otranto-Leuca coast.

Previous studies

Grotta Romanelli has been the subject of 146 years of discontinuous excavations and research. The data, results and interpretations of the palaeontological, archaeological, chemical and sedimentological data were often published in local or minor journals and are here summarised for the first time. Inside the cave, a thick deposit made of breccia, red soils and stalagmitic layers hosts a rich assemblage of fossils and archaeological artefacts that has been the object of several excavation campaigns. To avoid confusion, in the present paper we use Terra Rossa to indicate red soils and "terre rosse" and "terre brune" to indicate the infilling sediments of the cave, accepting the terminology used by Blanc (1920).

The history of the excavations

In 1874, during a campaign of investigation on behalf of the Provincial Deputation of Terra d'Otranto aimed at identifying sites of archaeological and palaeontological interest, Ulderico Botti became aware of a cave, close to Zinzulusa Cave and called Grotta Romanelli. Botti (1874) described the cave as inaccessible due to an unconsolidated deposit that filled the entrance almost completely and he therefore focused his interest on the breccia outside the cavity, publishing the fossil materials contained therein. In 1900, Paolo Emilio Stasi directed attention to the infilling deposits of the cave and their rich palaeontological and archaeological content (Stasi & Regalia 1904). These authors carried out the first palaeontological studies on the remains found in the infilling sediments and demonstrated the great importance of the site as the first record of the Palaeolithic in Italy. The authors divided the sedimentary sequence into two parts, the so called "terre brune" in the upper part, containing fossil remains representing a cold-climate vertebrate faunal assemblage, and the so called "Bolo" or "terre rosse" in the lower part, containing a more diverse vertebrate fauna (Tab. 1). This discovery had great

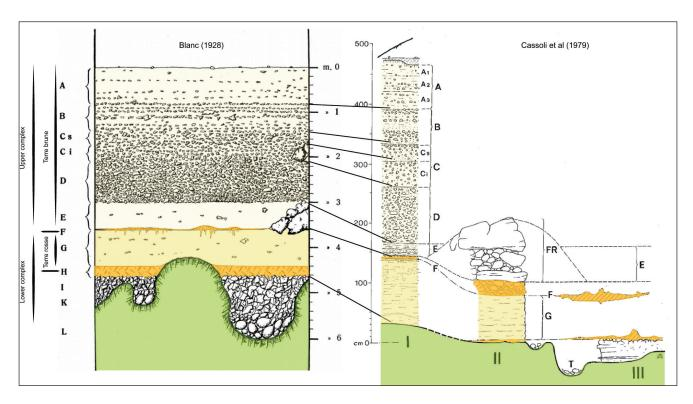


Fig. 3 - Stratigraphy of the Grotta Romanelli infilling deposits (from Blanc 1928 & Cassoli et al. 1979, coloured). The original lettering of the infilling deposits is shown (Blanc 1920) together with the subdivision used in this paper. The horizontal lines indicate the stalagmitic layers.

international significance and gave rise to a heated debate among important personalities of the time, such as L. Pigorini, A. Mochi, H. Breuil and E. Cartilhac (Ingravallo 2003).

In 1914, G.A. Blanc began a pioneering excavation campaign, during which the first systematic archaeological/palaeontological and stratigraphic study using scientific methods was carried out. Blanc (1920) carried out a careful study of the stratigraphy (Fig. 3) and of the faunal assemblages (Tab. 1) in each layer. He extensively studied the infilling deposits (Fig. 3) and distinguished: the upper complex, the "terre brune" (layers A-E) (360 cm) bearing upper Palaeolithic tools and a cold climate vertebrate fauna including Pinguinus impennis (= Alca impennis in Blanc 1927); the stalagmitic layer F (0-5 cm); the lower complex (G-K), including the "terre rosse" (60-80 cm), bearing a diversified vertebrate fauna (including Palaeoloxodon antiquus, Hippopotamus amphibius and other taxa, see Tab. 1) and Mousterian limestone artefacts, the stalagmitic layer H (20 cm), the bone breccia (0-100 cm) and the beach deposits (0-60 cm) (Blanc 1920, 1928; Piperno 1974). Blanc (1920) considered layer F as the boundary between two worlds, characterised by different climates and thus different fossils and lithic tools. Outside the

cave, a breccia rich in vertebrate remains partially closed the entrance and was related either to layer F or to the underlying stalagmitic layer (layer H) (Blanc 1928; Cassoli et al. 1979). Blanc suggested that the fossil remains from the lower part (layers G-K) could pertain to warm climatic conditions whereas the stalagmitic layer H represented a humid and possibly cold period. In contrast, the fauna recovered from the "terre brune" indicated cold climatic conditions. Furthermore, he pointed out the crucial importance of the stalagmitic layer F as the boundary marking the passage from warm to cold climatic conditions. Blanc's excavations were attended by eminent scholars such as the Abbé Breuil, L. Cardini, H. Obermaier, Blanc's son, who from 1954 directed the excavations alongside his father, P. Cassoli and P. Graziosi, many of them members of the Italian Institute of Human Paleontology (IsIPU). During the 1960s, several excavation campaigns were carried out by the IsIPU, under the direction of Cardini (Blanc et al. 1962; Cardini 1963; Cardini & Biddittu 1967) with the participation of M. Piperno, I. Biddittu, G. Carancini, P. Cassoli and M. Taschini. The Salentine Speleological Group provided support during these excavations. The main stratigraphic and lithic industry data were synthe-

sized in Piperno (1974), who ascribed several fossils coming from the base of the "terre rosse" to *Capra ibex*. Moreover, he suggested that these finds could be associated with the same climatic conditions in which the underlying layer (layer H) was deposited.

Sedimentology and geochemistry of the cave deposits

The sedimentology and geochemistry of the infilling deposits of Grotta Romanelli were discussed in numerous studies (Blanc 1938; Blanc & Cortesi 1941; Lazzari 1955; Cortesi 1958; Garavelli et al. 1974).

The sedimentological characterization showed that the "terre rosse" and "terre brune" are mainly composed of clay, which represents the 59% of the sediments (Fig. 4) (Cortesi 1958). The mineralogy of the "terre rosse" is represented by quartz, which is the principal mineral constituent in the coarser grain size, where many other mineral phases were also recognized: chalcedony (radiolarians and unidentified biogenic fragments), glauconite, feldspars, kaolinite, oxides and hydroxides. The fraction below 0.02 mm revealed the presence of siltose quartz and an increasing quantity of clay minerals of the illite and kaolinite groups. On the basis of these findings Cortesi supported an eolian origin for these deposits, as Blanc (1920) had already contended using microscopic observation that revealed rounded and abraded quartz.

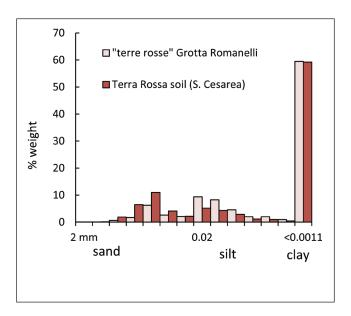


Fig. 4 - Histograms of grain size distribution of "terre rosse" from Grotta Romanelli and Terra Rossa soil that crops out at S. Cesarea Terme (from Cortesi 1958).

Nevertheless, a certain contribution of water (of varying nature) to the deposition process was not completely excluded because of the presence of glauconite, chalcedony, and Fe-Mn concretions.

The principal geochemical features reviewed are listed in Table 2 (Blanc 1938; Blanc & Cortesi 1941; Cortesi 1958). The "terre brune" and "terre rosse" deposits are chemically very similar; this may point to the same genesis for these deposits. The carbonate content was about 10-15 wt.% by

Sample	Grain size (mm)	Ref.	SiO ₂	Al ₂ O ₃	Fe ₂ O ₃	CaO	MgO	Na ₂ O	K ₂ O	MnO	TiO ₂	P ₂ O ₅	H ₂ O	Carbonates	Total	Humic acids	pН	SSR
Level I	< 2	a, b	18.42	11.25	3.13	32.32	1.65	0.01	tr.	0.01	0.35			34.37	101.51	0.08-0.12	9.3	2.36
Level G	< 2	a, b	56.10	16.71	8.04	6.4	0.15	tr.	0.01	0.09	0.92			13.02	101.44	0.24	7.5	1.71
Level A-E	< 2	a, b	49.00	21.77	9.89	2.25	0.1	tr.	_	0.12	0.81			15.25	99.19	2.3-2.7	7.2	1.76
Level I	< 0.002	a, b	51.19	25.22	4.71	1.35	tr.	tr.	tr.	0.07	0.88			15.54	98.96	0.12		
Level G	< 0.002	a, b	45.10	32.39	10.12	0.1	tr.	_	tr.	0.11	1.05			10.15	99.02	0.32		
Level A-E	< 0.002	a, b	43.65	32.75	10.8	0.15	_	tr.	0.01	0.17	0.95			13.60	102.08	1.05		
Level G	0.02-0.055	С	78.05	9.48	4.42	0.5	0.08	1	3	0.25	1.4	0.1	1.98		100.26			1.07
Level G	0.055-0.0028	С	67.96	13.77	6.82	0.5	0.4	0.65	3.3	0.5	1.7	0.2	4.1		99.90			1.37
Level G	0.0028-0.002	С	63.66	16.41	7.31	0.3	0.6	0.45	3.5	0.5	1.8	0.2	5.28		100.01			1.57
Level G	0.002-0.0014	С	60.13	19.17	7.13	0.5	0.7	0.4	3.6	0.5	1.9	0.2	5.82		100.05			1.75
Level G	0.0014-0.0011	С	55.25	22.21	7.94	0.45	1.2	0.3	3.6	0.7	1.8	0.2	6.8		100.45			1.82
Level G	< 0.0011	С	44.94	29.55	10.51	0.1	0.76	0.8	2.9	0.1	0.9	0.5	9.11		100.17			2.02
Level G	< 0.0011	С	44.97	29.68	9.86	0.1	0.29	1.1	3	0.1	0.9	0.6	10		100.6			2.06
Level G	< 0.0011	С	44.54	30.09	10.73	0.1	0.61	0.8	2.4	0.03	0.9	0.7	9.5		100.4			2.01
Level G	< 0.0011	С	44.86	30.06	10.88	0.1	0.74	0.6	2.8	0.1	0.9	0.1	9.02		100.16			2.02
TR soil	0.02-0.055	С	79.91	7.50	5.41	0.6	0.1	0.5	1.8	0.07	1.4	0.2	2.1		99.59			1.16
TR soil	0.055-0.0028	С	68.65	13.03	8.55	0.5	0.6	0.3	1.95	0.08	1.9	0.25	4.48		100.29			1.62
TR soil	0.0028-0.002	С	62.57	16.15	8.64	0.1	0.8	0.3	2.2	0.08	2.2	0.3	6.3		99.64			1.70
TR soil	0.002-0.0014	С	59.04	19.86	8.38	0.1	0.2	0.5	2.65	0.1	2.2	0.34	6.88		100.25			1.63
TR soil	0.0014-0.0011	c	52.91	22.63	10.61	0.1	1.2	0.8	2.95	0.1	2.2	0.4	6.8		100.7			1.65
TR soil	< 0.0011	С	45.14	30.62	10.54	0.07	0.78	0.45	2.3	0.04	0.9	0.04	9.55		100.43			2.01
TR soil	< 0.0011	С	44.85	30.33	10.92	0.07	1.32	0.6	2.2	0.02	0.9	0.02	9.3		100.53			2.01
TR soil	< 0.0011	С	43.89	30.65	10.5	0.1	1.11	0.4	2.8	0.1	0.9	0.1	9.76		100.31			1.96
TR soil	< 0.0011	с	44.18	30.43	10.84	0.07	1.18	0.4	2.2	_	0.8	-	9.87		99.97			1.99

Tab. 2 - Major element content, humus level, pH values, and silica/sesquioxide ratios [SSR= (SiO₂/60)/(Al₂O₃/102) + (Fe₂O₃/160)] of bulk, silt and clay fractions of samples from Grotta Romanelli (Layers I, G and A-E) and from Terra Rossa soil of S. Cesarea Terme (TR soil). All the major element values are in weight percent. Ref.: (a) Blanc 1938 (II), (b) Blanc & Cortesi 1941, (c) Cortesi 1958.

Sample	SiO ₂	TiO ₂	ZrO_2	Al_2O_3	Fe ₂ O ₃	FeO	MnO	MgO	CaO	BaO	K ₂ O	Na ₂ O	Cl	SO_3	P_2O_5	CO_2	H ₂ O ⁻	H_2O^+	Total
Pumice (Grotta Romanelli)	49	0.3	0.03	16.33	5.05	3.7	0.1	3.42	8.48	0.04	1.11	3.65	1.4	0.18	0.14	0.2	4.35	3.41	100.89
Hauyne tephrite (Melfi)	48.63	0.88		18.27	4.35	1.73	0.18	3.24	8.31		2.48	2.65	0.06	0.04	1		3.75	4.15	99.72
Leucite- tephrite (Servialto)	43.82	1		16.62	4.73	3.32	0.19	4.75	11.35		2.65	4.88	0.61	0.71	0.97		1.27	3.16	100.03
Hauyne tephrite (Rionero)	48.38	0.66		22.83	3.4	2.66		1.96	6.66		4.31	5.15	0.45	1.48	0.45		0.42	1.38	100.19

Tab. 3 - Chemical composition of pumice from Grotta Romanelli and other volcanic products from Mt. Vulture volcano. Data from Lazzari (1955).

weight, which Blanc (1938) and Blanc & Cortesi (1941) contended mostly derived from erosion of the limestone of the cave's vault and, in turn, influenced the soil pH values (Tab. 2). The "terre brune" showed a relatively high percentage of humic acids (~2.5 wt.%), which conferred the brownish colour on the deposit and was related to a phase of cold climate with slow decomposition of organic matter. A lower content of humic acids was measured in the "terre rosse" (~0.3 wt.%).

The "terre rosse" of GR and S. Cesarea Terme are similar with respect to chemical and mineralogical composition, as well as particle size distribution (Fig. 4). Cortesi (1958) attributed this similarity to a common origin.

In summary, according to the previous studies, the sediments of the "terre brune" and "terre rosse" were mainly considered to have an eolian origin. They are predominantly composed of argillaceous material and, to a lesser degree, of quartz, which dominates the coarser fraction of the entire sedimentary body. These deposits may represent different climatic and environmental conditions.

Volcanic and organic deposits

Other minor deposits have been identified in the Romanelli cave, such as the K layer reported by Blanc (1938), characterized by pumice fragments and a pumice lenticular deposit, 15 cm thick at most, which lies on the bedrock. The latter was identified by Lazzari (1955) who related it to the Mt. Vulture volcanic eruptions. Cortesi (1958) also attributed the presence of pumice to the Mt. Vulture volcano eruptions, to justify the occurrence of traces of ilmenite and titanite in the sediments. The layer identified by Lazzari (1955) consists of rounded pumice fragments, with a diameter of 2-18 mm and reddish in colour in the upper part of the layer, perhaps due to the oxidation of iron compounds. Chemical analysis confirmed that alteration affected

this material (Tab. 3).

Finally, several crystals of mellite, a rare mineral typically associated with lignite deposits, were identified within a carbonaceous layer considered as the remnant of a hearth of Palaeolithic age and interbedded in the "terre rosse" deposit (Garavelli et al. 1974).

The palaeontological data

In the 1990s, the archaeozoological laboratory of the Pigorini Museum (Rome) began a detailed study of the fossil bird remains from the "terre brune" (layer A-E) (Cassoli 1992; Cassoli & Tagliacozzo 1997; Cassoli et al. 2003; Tagliacozzo & Gala 2000, 2001; Gala & Tagliacozzo 2010). One hundred and nine different species were identified on the basis of about 32.200 fossil remains, representing the largest osteological sample of birds from the Italian Palaeolithic (Tab. 4, Cassoli & Tagliacozzo 1997). The analysis of the sample highlighted the prevalence of temperate species (75% of the remains), mainly representing steppic and grassland environments (72.6%). The occurrence of North Atlantic and subarctic marine species (23%), such as *Pinguinus impennis*, was also reported (Cassoli et al, 2003). Fish remains were also reported for the first time from the "terre brune" (Tab. 5) (Blanc 1920; Cassoli et al. 2003).

Tagliacozzo (2003) focused on the fossil mammal remains coming from the "terre brune" (layer A-E) (Fig. 3). His review of these remains highlighted that several species were mistakenly reported by Blanc (1920, 1928), such as *Crocuta crocuta spelaea*, *Lutra lutra* and *Capra ibex*. At present, the majority of data available about the mammal fauna assemblage from the "terre rosse" (layer G) are those reported by Blanc (1920). Only the canid and rhino remains from the "terre rosse" (layer G) were recently described by Sardella et al. (2014) and Pandolfi et al. (2017) respectively.

Authors	Authors	C	accoli & Ta	aliocozzo 1	997 & Cass	olietal 20	000	R	lanc 10	20, 192	7
Gavia stellata 4				Υ							
Gavia artica								1.0.	υ.		-
Podiceps eristatus 2											
Podless nigricollis											
Puffinis puffinis			1		1						
Phalacrocorox arabob 6				1							
Phalacrocorax carbo Pelecanus crispus 1		6	4	36	9	3	4				
Pelecunis crispus	Phalacrocorax arstotelis			2	3						
Nycticorus Nycticorus	Phalacrocorax carbo							X			
Ardea cinerea											
Cygnus cygnus 2											
Anser piakelis											
Cygnismiscicus											
Anser brachyrhyneus		198	213	620	200	128	35				
Anser arythropus								r			
Anser enghropus Anser anser 11 12 45 7 9 2 Anser anser 11 12 45 7 9 9 2 Anser anser Anser anser 11 12 45 7 9 9 2 Anser acerulescens 8 3 10 6 3 Branta (Bernicola) leucopsis 17 9 56 26 19 17 ff Branta englicolis 5 10 31 9 1 1 Anser ferus Anser fundoma 1 1 1 Anser ferus Anser fundoma Anser ferus Anser fundoma 1 1 1 1 Anser ferus Anser fundoma Anser fundoma Anser ferus Anser fundoma Ans						222					
Anser anser								fr		m.r.	
Anser caerulescens											
Branta (Bernicola) leucopsis 17 9 56 26 19 17 fr Branta bernicla 252 265 856 231 130 125 fr Branta abernicollis 5 10 31 9 1 1							2	1			
Branta bernicla							17	£			
Branta ruficollis								_	-		-
Tadoma tadoma								II			
Anser ferus					9	1	1				
Anser segetum		1	1	1				fr			
Anser finmarchicus		-									
Anas (Mareca) penelope 38		-						11			
Anas strepera 20 20 56 10 6 11		38	40	114	26	14	9	fr			
Anas (Nettion) crecca 3							-				
Anas platyrhynchos		-	-					fr			
Anas acuta 7 3 10 3 1 4 4 Anas querquedula 2 2 4 1 4 1 4 1 4 1 4 1 4 1 4 1 4 1 4 1 4 4 1 4 4 1 4 4 1 4 4 1 4 4 1 4 4 1 4 4 1 4 </td <td></td> <td></td> <td></td> <td></td> <td></td> <td></td> <td>-</td> <td></td> <td></td> <td></td> <td></td>							-				
Anas querquedula		7	3		3	1	4				
Anas clypeata											
Netta rufina		2	2		1						
Aythya fuligula		1	1	4	1						
Aythya fuligula		6	7	26	3	1	3				
Clangula hyemalis	Aythya nyroca	1	1	3	2						
Melanitta fusca 2 3 1 1 Bucephala clangula 1 1 1 Mergus serrator 1 1 1 Oxyura leucocephala 2	Aythya fuligula	1									
Bucephala clangula	Clangula hyemalis	1		2	2						
Mergellusus abellus	Melanitta fusca	2		3	1	1					
Mergus serrator											
Oxyura leucocephala		1									
Haliaeetus albicilla				1							
Syps fulvus			2								
Aegypius monachus											
Circus aeruginosus 1 5 1 2 1 1 1 2 1 1 2 1 1 2 1 1 3 1 1 1 1 1 1 2 1 3 1		1	1			2		r			
Circus cyaneus 1 2 1					1						
Circus macrourus 1 1 2 1 X Accipiter gentilis 1 2 1 X X Buteo(Archibuteo) lagopus 2 X X Aquila heliaca 1 3 10 2 1 X Aquila chrysaetos 4 4 38 13 3 4 Y Aquila sp. r		1		5							
Accipiter gentilis						I					
Buteo(Archibuteo) lagopus		1			1						
Aquila heliaca 1 3 10 2 1 1 Aquila chrysaetos 4 4 38 13 3 4 Aquila sp. r r r r Falco timunculus 8 4 55 8 2 3 Falco vespertinus 3 - - - Falco subbuteo 2 1 8 5 3 2 Falco elenorae 4 3 - - Falco peregrinus 2 1 7 4 - Falco sp. X X Alectoris graeca 1 3 1 1 Alectoris ruía 2 1 1 1			1			l		37			
Aquila chrysaetos 4 4 38 13 3 4 Aquila sp.			2					X			
Aquila sp. r r r Falco tinnunculus 8 4 55 8 2 3 Falco vespertinus 3 5 3 2 Falco elenorae 4 3 2 Falco peregrinus 2 1 7 4 Falco sp. X X Alectoris graeca 1 3 1 1 Alectoris rufa 2 1 1 1				-			4	1			
Falco timunculus 8 4 55 8 2 3 Falco vespertinus 3 3 3 2 Falco subbuteo 2 1 8 5 3 2 Falco elenorae 4 3 3 4 5 Falco peregrinus 2 1 7 4 4 7 Falco sp. X 8 2 3 1 1 1 1 Alectoris rufa 2 1 1 1 1 1		4	4	38	1.5		4	-	-		-
Falco vespertinus 3 3 2 1 8 5 3 2 2 1 8 5 3 2 2 1 7 4 3 3 4 3 4 7 4 4 3 4 7 4 8 7 4 8 7 8		0	4	55	0	2	2	r			r
Falco subbuteo 2 1 8 5 3 2 Falco elenorae 4 3		- 0	4		٥		3	1			
Falco elenorae 4 3 Falco peregrinus 2 1 7 4 Falco sp. X X Alectoris graeca 1 3 1 1 Alectoris rufa 2 1 1 1		2	1		- 5	2	2		-		
Falco peregrinus 2 1 7 4 X X X			1			3		1			
Falco sp. X Alectoris graeca 1 3 1 1 Alectoris rufa 2 1 1 1		2	1					+			
Alectoris graeca 1 3 1 1 Alectoris rufa 2 1 1 1			1				<u> </u>	Y			
Alectoris rufa 2 1 1 1		1		3		1	1				
			2	6	2	-		1			

Tab. 4a - Birds from Grotta Romanelli (Modified from Blanc 1920, 1927; Cassoli & Tagliacozzo 1997; Cassoli et al. 2000). Cassoli & Tagliacozzo (1997) & Cassoli et al. (2000) reported the number of fossil remains of each species coming from different levels. Blanc (1920) indicated the relative frequency of each species on a scale from 1 to 4 (m.r., r., fr., m.fr.) for each level. Blanc (1927) indicated only the occurrence of the species (X).

The canid remains from layer G are of special interest because of their peculiar features. Blanc (1920) referred skulls and other skeletal elements to *Canis lupus* and, tentatively, to the golden jackal *Canis aureus* and referred the same remains to the golden jackal in a palaeoenvironmental study (Blanc 1928). Later, different authors (Masini et al. 1990; Sala et al. 1992) discussed the taxonomy of the Romanelli "wolf" that, given its size and morphology, could be referred to the Early-Middle Pleistocene small-sized wolf *Canis mosbachensis*.

The co-occurrence of large mammals (elephants, hippos and rhinos; Table 1) and lithic artefacts with supposed archaic features led Masini et al. (1990) and Sala et al. (1992) to suggest an older age for the lower layers. On the other hand, Blanc (1920) and Mastronuzzi et al. (2007) constrained the terrace at the base of the cave deposits to MIS 5e, considering that the present elevation of the GR terrace (7.4 m asl) is roughly the same as the deposits with *Persististrombus latus* (Gmelin, 1791) (= *Strombus bubonius* Lamarck, 1822) occurring in

Tab. 4b - Birds from Grotta Romanelli (Modified from Blanc 1920, 1927; Cassoli & Tagliacozzo 1997; Cassoli et al. 2000). Cassoli & Tagliacozzo (1997) & Cassoli et al. (2000) reported the number of fossil remains of each species coming from different levels. Blanc (1920) indicated the relative frequency of each species on a scale from 1 to 4 (m.r., r., fr., m.fr.) for each level.

Species Layer	Authors	Ca	ssoli & Ta	gliacozzo 1	997 & Cass	soli et al. 20	000	В	Blanc 1920, 1927				
Turdus musicus													
A													
Callinula chloropus				4									
Fulica atra 3													
Grus glucoferamus 1		3	4	16	2	3		fr					
1 18 5 1 2 2 3 4 5 6 7 7 6 6 7 7 6 7 7							4						
Authropoides virgo			1										
Petrox Chis Defrax A339 2982 8472 2798 2047 1441 m.fr. fr			•			•	_						
Oils tarkar 29 19 189 88 26 205 fr r		4339	2982	8472	2798	2047	1441	m.fr.	fr				
Burhius oedicnemus									_				
Charadrius morinellus								-					
Pluvialis squatarola													
Pluvialis squatarola		3	1	1									
Vanellus vanellus						1							
Philomachus pugnax		2											
Scolopax rusticola					_	•							
Limosa limosa			1										
Numenius phaeopus 35			1	1							†		
Numenius arquata		35	13		7	3	4	1			1		
Larus argentatus		33	1.5	12		,	,				 		
Larus marinus		1			1			1			1		
Laurus ridibundus	0	1		1	1						 		
Rissa tridactyla				1	1			-					
Pinguinus impennis				1				1					
Pterocles orientalis		1	2		3			-					
Peterocles alchata		1		0	3			1					
Columba livia 2		2		6	1								
Columba oenas						2	72	£	f.		-		
Streptotelia turtur									11		1		
Tyto alba			13	4/	20	3	200	- 11					
Otus scops 1				2									
Bubo bubo													
Nyctea scandiaca		1		1	1								
Athene noctua					1								
Asio otus		2	1		2	2							
Asio flammeus						3							
Apus apus						0	20						
Galerida cristata			11	8/	29	9							
Hirundo rupestris							1						
Hirundo rustica		1		2									
Tardus pilaris			1										
Tardus pilaris 1 2 1													
Tardus iliacus 1		1											
Tardus viscivorus						1							
Pica pica 2		1											
Nucifraga caryocatactes		2									1		
Pyrrhocorax graculus			1		I		1				-		
Pyrrhocorax pyrrhocorax		1			2						-		
Corvus(Lycos) monedula	ž Ü		I				_						
Corvus frugilegus											<u> </u>		
Corvus corone		19	4			1		r			r		
Corvus corax 1 5 2 1 1 r r Corvus cornix 86 52 26 5 281 5 Susrnus vulgaris 86 52 26 5 281 5 Loxia curvirostra 1 1 1 1 1 Pyrrhula pyrrhula 1 1 1 1 1 1 Colymbus settentrionalis r r 1						_							
Corvus cornix			1										
Sturnus vulgaris 86 52 26 5 281 Loxia curvirostra 1		1		5	2	1	1				r		
Loxia curvirostra 1 1					_			r			<u> </u>		
Pyrrhula pyrrhula 1 Colymbus settentrionalis r		86	52		5		281				<u> </u>		
Colymbus settentrionalis r				1							<u> </u>		
		1									<u> </u>		
Turdus sp. r								r			<u> </u>		
· · · · · · · · · · · · · · · · · · ·	Turdus sp.										r		

the Gallipoli area, along the Ionian coastline.

Today *P. latus* is restricted to the eastern Atlantic Region, and the association of this taxon with other mollusc species constitutes the so-called Senegalese Faunal Complex, marking Mediterranean seawater warming during interglacial episodes along the Pleistocene, in particular MIS 5e (Cuerda 1987; Torres et al. 2010).

Some authors have suggested that the supposed archaic nature of the vertebrate fauna from the "terre rosse", and of the wolf in particular, might be explained by the occurrence in the Salentine peninsula of a refugium area during the Late Pleistocene (Di Stefano et al. 1994). The

different interpretations remained unresolved for decades, but, despite the crucial role played by the taxonomy of the canid from the "terre rosse", no description and illustrations of the fossils were provided until Sardella et al. (2014). At that time, two skulls were studied and the peculiar features of the canid confirmed. The canid discovered by Blanc has a primitive set of characters and is medium-sized, but it fits within the huge variability of the modern wolf, *Canis lupus*, and its features may be explained by referring it to a southern population of wolves, smaller and lighter than the northern robust and larger wolves (Sardella et al. 2014). Despite the generally primitive characters

Authors			Blanc 1920						
Species	A	В	C	D	E	A-E	NR	% NR	B.
Murena helena	1		1	1		1	5	2.19	
Belone belone	9	5	4			5	23	10.09	
Mugil cephalus	22	3	16	8	4	12	65	28.51	
Labrus sp.	15	18	11	2	4	12	62	27.19	
Crenilabrus sp.	1	5	1			3	10	4.39	
Sparus aurata	1						1	0.44	
Dentex dentex			1				1	0.88	m.fr.
Pagellus bogaraveo						3	3	1.32	
Diplodus sargus						3	3	1.32	
Sarpa salpa	17	3	11	1	2	3	37	16.23	
Dicentrachus labrax		1	6	2		6	15	6.58	
Dicentrachus punctatus	1				1		2	0.88	

Tab. 5 - Fishes from the "terre brune" layers of Grotta Romanelli (Modified from Blanc 1920; Cassoli et al. 2000). Cassoli et al. (2000) reported the number of fossil remains of each species coming from different levels. Blanc (1920) indicated the relative frequency of each species on a scale from 1 to 4 (m.r., r., fr., m.fr.) for each level.

of the Romanelli canid, (such as slender muzzle with a short palatal area, tooth crowding, rounded neurocranium with a gently sloping forehead and low sagittal and nuchal crests, and reduced tympanic bullae) the biochronological significance of such features needs to be considered with caution and using a multidisciplinary approach. Gliozzi et al. (1997) choose the first occurrence in Italy of Canis lupus, together with those of Megaloceros giganteus and Ursus spelaeus, as the bio-events that defined the beginning of the Aurelian Mammal Age during the late Middle Pleistocene. Therefore, an attribution to a medium-sized Mediterranean wolf is in accordance with a late Middle to Late Pleistocene age. In addition, the fossils from the "terre rosse" need to be investigated in detail to evaluate their biochronological significance. In general, the fossil remains recovered in the cave have never been re-studied in depth by later authors, and a revision and update of the faunal list is currently under way. The rhino remains from the "terre rosse" (layer G) previously referred to Rhinoceros merckii (=Stephanorhinus kirchbergensis) by Stasi & Regalia (1904) and Blanc (1920, 1928), have recently been revised by Pandolfi & et al. (2017) who referred them to the Late Pleistocene narrow nosed rhino Stephanorhinus hemitoechus. Moreover, Pandolfi & Tagliacozzo (2013) carried out a review of the material from layer I, and referred a single isolated proximal epiphysis of a third metacarpal to Coelodonta antiquitatis. In Italy, the distribution of this species is limited to part of the Late Pleistocene, and taxonomic attribution based on fragmentary postcranial remains has to be considered with caution.

The study of the canid skulls and preliminary attributions of the large mammals from the lower level suggests a late Middle to Late Pleistocene age, therefore a combination of palaeontological data and radiometric and stratigraphic analyses is needed to clarify its age.

The archaeological data

Stasi and Regalia (1904) discovered human bones buried in the "terre brune". They described several remains, such as one adult and two younger complete skeletons and some mandibles, now stored in the Anthropology Museum of the University Federico II (Naples). During more recent excavations, other remains were discovered and studied by Fabbri (1987) and stored in the IsIPU collection.

During the excavations carried out by Blanc (1920, 1928) and Cardini and Biddittu (1964-67), many lithic and bone artefacts were recovered, demonstrating human occupation in different stratigraphic layers (Blanc 1928; Laplace 1966; Taschini & Bietti 1972; Palma di Cesnola et al. 1983). In the "terre brune", 111 artefacts of portable art were recovered (Graziosi 1932-1933; Acanfora 1967). The engraved stones show some zoomorphic motifs, mostly incomplete; linear motifs predominate, and evidence a strong homogeneity in graphic style and source of inspiration (Frediani & Martini 2003).

The lithic industry from the upper complex (A-E) is very abundant, with about 10.000 tools recovered. Layer C is particularly rich, with 5800 artefacts, whereas layer E has yielded only 200 tools. The tools include endscrapers and burins, as well as many backed truncated tools. According to Bietti (2003), the industry of the upper complex (A-E) shows the peculiarity of an accurately retouched point on a blade, bladelet, or flake, sometimes double and, accordingly, bipointed, and of some geometric microliths (rare rectangles and frequent circular segments produced by micro burin technique). The features of the lithic industry yielded by the terre brune could be assigned to the final Epigravettian, the so-called Romanellian (Mussi 2002; Bietti 2003). The bone industry was recovered only from the levels A-E, with a total number of 56 tools, of which 27 came from layer C (Molari 2003).

Few lithic tools and no bone artefacts were

Fig. 5 - List of published ages relative to Grotta Romanelli (*Alessio et al. 1965; Bella et al. 1958; °Vogel & Waterbolk 1963; #Fornaca-Rinaldi & Radmilli 1968). The lettering of the layers refers to the stratigraphic layers as reported in Fig. 3. The palaeoclimatic interpretation reports the considerations inferred from the vertebrate assemblages relative to each layer (Blanc 1920, 1924) and confirmed by the geochemical analyses (Cortesi 1958). Blanc (1920) referred the entire sequence, from A to K, to the Late Pleistocene.

Des	cription	Layer	Dated material	Age (yrs BP)	Sample	Method	Paleoclimatic interpretation
		A	Humic acid	9050±100	*R-54	C14	
		A	Charcoal	11800±600	*R-58	C14	
		В	Humic acid	11960±320	*R-56	C14	
		В	Humic acid	11930±520	§R-56	C14	
Upper	Terre brune	A	Charcoal	9880±100	°GrN-2056	C14	Cold
complex	Terre brune	A	Charcoal	10320±130	°GrN-2305	C14	Colu
		С	Charcoal	10390±80	°GrN-2153	C14	
		С	Charcoal	9790±80	°GrN-2154	C14	
		D	Charcoal	10640±100	°GrN-2155	C14	
		Е					
Stalag	mitic layer	F	Calcite	40000±3250	*Stalagmite F	U/Th	Humid
	Terre rosse	G					Warm and arid
Lower	Stalagmitic layer	Н	Calcite	<69000	#Stalagmite H	U/Th	Humid
complex	Breccia	I					Warm and arid
	Beach deposit	K					Warm (Tyrrhenian)

recovered from the lower complex (Blanc 1920, 1928; Piperno 1974; Palma di Cesnola 2003). The lithic industry of layer G has been referred to the Mousterian and is characterised by 1105 limestone tools and a single flint tool (Piperno 1974). This latter author highlighted the peculiarity of these lithic artefacts and he also noticed the lack of Levallois points and the lack of shell tools on *Callista chione*. Blanc (1928) suggested that the stalagmitic layer H was archaeologically sterile, although he identified fragments of charred bones in the thin coal beds.

Remains of fireplaces were discovered in layers I-K (Blanc 1928; Piperno 1974), associated with some limestone, flint and quartzite tools, and a pebble of ochre, which are evidence of the first occupation of the cave by humans.

Rock art

Evidence of human occupation of the site also comes from the cave art: engravings on the walls and vault (Blanc 1940; Frediani & Martini 2003). The cave walls are engraved, but probably were painted too, as a slab with red figures found in the archaeological layers suggests (Blanc 1938).

The figurative palimpsest of GR, according to the literature includes: two bovids, a deer, feminine silhouettes, geometric figures, lines and a

supposed "Gönnersdorf-style" feminine silhouette (Ciccarese 2000; Graziosi 1973; Mussi et al. 2008). For about half a century, GR was the only Italian site with cave art referable to the upper Palaeolithic and it is still considered unique for its huge rock art heritage.

The chronological framework

The palaeoclimatic interpretation inferred from the vertebrate assemblage, and the relative chronology, were considered of such a great importance that it was decided to carry out C14 dating on layers A-E. For this reason, during the 1954 exploration Blanc and Cardini collected three samples, from layers A, B and E respectively (Fig. 5), that were dated in the laboratory of the University La Sapienza in Rome (Bella et al. 1958; Alessio et al. 1964, 1965). Vogel and Waterbolk (1963) obtained five C14 dates on charcoal from layers A-E (Fig. 5).

Two speleothems from GR were dated by Fornaca-Rinaldi by means of the 230Th/234Th method (Fornaca-Rinaldi 1968a, 1968b; Fornaca-Rinaldi & Radmilli 1968). The first sample is the stalagmitic layer F between the "terre rosse", containing some remains of Mousterian industry (Piperno 1974), and the "terre brune" containing some remains of Upper Palaeolithic industry (Bietti

2003), with an age of 40 ± 3.2 kyr (Fig. 5). The second sample is erroneously attributed to layer F (Fornaca-Rinaldi 1968b, p. 121). According to the description, it is a stalagmite cementing the breccia on the last Tyrrhenian beach and it therefore represents layer H, and with an apparent age of 69 kyr (no error is associated to this date) (Fig. 5). Later, Mastronuzzi et al. (2007) dated by U/Th methods the algal rim of *Tanarea* sp. collected at the base of the notch placed at 9.7m asl just outside GR and considered the result (51.5±2.1 kyr sample RM1, Lab.Id. 6662) not useful.

FIELD WORK

With the permission of the Soprintendenza archeologia, belle arti e paesaggio delle province di Brindisi, Lecce e Taranto (former Soprintendenza archeologica), a new excavation campaign was organized during the summer of 2015. Already during the first field surveys, it was evident that the deposits inside the cave had been extensively removed by the earlier excavations. The first task of the team was to clean all the sections and to differentiate the in-situ deposits from the natural accumulation due to erosion and the reworked material, a remnant of the previous excavations.

The photographic archive of the first excavations reveals a sediment infilling the cave from floor to ceiling (Fig. 6a, c) in contrast to today. At present, the remaining infilling sediment is quite reduced (Fig. 6b, d) by official and, unfortunately, also unofficial excavations.

The first step of the new excavations was to recognise the stratigraphic layers described by Blanc (1920). A simple comparison with old photos showed clearly that the uppermost layers (A and B?) are most likely lost. The lower complex also has been strongly affected by older excavations but the trenches made by Blanc are still visible (Fig. 6d).

The potholes on the basal surface are still visible but devoid of sediments.

The rock art is badly preserved due to several factors affecting it: organics (lichens, both crustose and foliose, algae, fungi and spider nests), which are differently distributed on the cave walls, obstructing the scars of the engravings; physical and chemical weathering, causing erosion and fracturing of the rock surfaces; and anthropic actions (the residuals

of the moulding made in the 1930s, recent paintings). The systematic documentation and study of the rock art is among the main objectives of the fieldwork in progress, in order to establish a more precise relationship between the rock art ensemble and the archaeological layers and to update the study of the GR rock art in the light of the most recent Italian and Euro-Mediterranean rock art studies.

THE GROTTA ROMANELLI OXYMORON

The gathering of all the available data from GR has demonstrated the contradiction existing between the faunal assemblage and the archaeological material (Masini et al. 1990; Sala et al. 1992).

The lower complex has been referred to a warm and arid climatic interval (Fig. 5) on the basis of the vertebrate fauna (Blanc 1920, 1928). It is characterised by the occurrence of large mammals such as P. antiquus and H. amphibius that cannot be considered biochronological markers, but are distributed from the Middle Pleistocene to the Late Pleistocene. The presence of such large mammals and of a canid that has been compared to C. mosbachensis, a primitive wolf distributed from the Early to the Middle Pleistocene, supports the supposed older age of the lower complex (Masini et al. 1990; Sala et al. 1992). However, the canid, despite its peculiar set of characters and its relatively reduced size, can be considered as a Mediterranean wolf referable to C. lupus (Sardella et al. 2014), and consistent with a late Middle to Late Pleistocene age. The earliest "true wolves" occurred in Italy in the late Middle Pleistocene, and therefore the canid from the "terre rosse" cannot be considered a biochronological marker restricted to the Late Pleistocene. In the SP, Middle Palaeolithic industries were reported from Grotta del Cavallo (Sarti et al. 1998; Sarti et al. 2002), Riparo Marcello Zei (Dantoni & Nardi 1980), Grotta di Capelvenere (Giusti 1979, 1980), Serra Cicora (Spennato 1981) and Grotta dell'Alto (Palma di Cesnola 1967). In particular, the Grotta del Cavallo

Fig. 6 - The infilling deposits of Grotta Romanelli. Southwestern sector: a) in 1920 (Blanc 1920, Tav. 5); b) in 2016 (photo by Gianluca Gandini). Northwestern sector: c) in 1920 (Blanc 1920, Tav. 4); d) in 2016 (photo by Gianluca Gandini). The letters indicate the stratigraphy reported by Blanc (1920).



stratigraphy preserves some Mousterian layers (F-M), with an evolved trend in Mousterian industries from the bottom to the top (Douka & Spinapolice 2012). Layer M, attributed to a Quina Mousterian (Palma di Cesnola 1966a, 1966b), included large tools on limestone, smaller implements in flint and jasper, Mousterian points (Palma di Cesnola 1996b) and shell tools on the marine bivalve C. chione. The Grotta del Cavallo sequence (F-M) is constrained to between 47.530-43.000 (Romagnoli et al. 2014) and >107.000 (age of the tephra layer found in layer G, Douka & Spinapolice 2012). In addition, Mousterian artefacts from the other Salentine Peninsula sites have been defined as Quina Mousterian, including Mousterian points (Levallois) and shell tools on C. chione. The lithic industry recovered from the "terre rosse" of GR has been considered archaic due to the presence of artefacts and the lack of shell tools on C. chione, the lack of Levallois points, and the exclusive use of limestone (Piperno 1974). A stalagmitic layer, layer F, separates this complex from the upper "terre brune" complex that has been extensively dated by C14 (Fig. 5). These dates constrain the age of the "terre brune" (layers from A to D) to the earliest Holocene, although their lowermost portion (layer E) has never been dated. The "terre brune", rich in organic matter, represent a cold and humid palaeoenvironment (Blanc 1920, 1928). As a matter of fact, layer E has yielded extremely scarce fossil remains and artefacts in comparison to the rest of the "terre brune" (Tabs 1, 2, 5). It is apparent that the abrupt change from eolic/residual sedimentation to calcium carbonate deposition could have been controlled either by climate oscillations or local events. The existence of the fossiliferous breccia outside the cave favours the hypothesis that the cave could have been sealed, totally or partially, hindering the entrance of animals and the occupation of humans for a certain amount of time.

The eolian sediments

The sediments of both terre rosse and terre brune have been related to eolian transport (Blanc & Cortesi 1941). The opening of GR faces E and develops in a WNW-ESE direction.

Data from anemometer stations located at Otranto-Palascia and Santa Maria di Leuca (Selicato et al. 2007) clearly show that the prevailing winds affecting the SP are those coming from N, NW and S. This pattern cannot explain the amount of sedi-

ment infilling the cave unless it is assumed that the prevailing wind had a different direction in the past. Previous research on another site along the Adriatic coast of Apulia (Riviera Sud di Manfredonia, De Santis & Caldara 2015) has demonstrated a prevalence and dominance of NE and E winds during the middle Holocene (up to c. 5.5 ka cal BP) and a change in this trend afterwards.

This change in prevailing wind directions is supposed to be linked to the expansion of the tropical dry Saharan belt, and thus the termination of the African Humid period (De Santis & Caldara 2015). During the Last Glacial Maximum (22±2 ka cal BP), when the eustatic sea level was around 120m lower than at present, the coastal plain in front of GR was supposed to be more than 20 km wide (Cassoli et al. 1979). This huge coastal plain hosted a variety of environments from a lagoon to a wetland, that could have been fringed by sand dunes (Cassoli et al. 1979). In particular, the occurrence of birds such as Pterocles archata (pin-tailed sandgrouse) indicates a terrestrial environment ranging from open semi-arid to an occasionally dried-out mud flat. Thus, the source of sediments in GR could be the flat plain overlooking the cave that, subject to sea level rise, progressively disappeared. An additional source could have been the eolian dust coming from N Africa (Moresi & Mongelli 1988), entering the cave blown by E and NE winds. At about 6 ka BP, the sea level in the investigated area was about -7 m below the modern sea level (Lambeck et al. 2004) and the coastal plain must have greatly diminished in size. In central Mediterranean lakes, it is well known that the percentage of eolian sediment content drastically decreased at ca 6000 - 5000 cal yrs BP (Narcisi 2000) confirming the change in wind regime evidenced by De Santis and Caldara (2015). This time frame is considered as a transitional phase between a cyclogenesis to the E-SE of the Italian peninsula and the more recent cyclogenesis to the W-NW (De Santis & Caldara 2015).

Conclusions

The new project about GR has provided the impetus to bring together the corpus of literature on the site that spans many decades: geochemical, chronological, palaeontological, anthropological and archaeological. The opening of the cave to new

studies requires not only a revision of all the existing literature but also an investigation into the exact provenance of the materials reported from previous studies.

The basis for the new field excavations has been the creation of a database with all the information relative to the content of the cave. Moreover, the first field work season (2015) has established the following points:

The extent of the deposits inside the cave is now extremely reduced compared to the situation depicted in the pictures provided by Blanc (1920).

Most of the layers described by Blanc (1920), Lazzari (1955) and Piperno (1974) are still preserved in the cave, although their thickness and areal distribution is variable.

Preliminary analysis of the fauna and the lithic tools from the lower complex suggests a possible late Middle to early Late Pleistocene age.

The location of GR at the south-eastern tip of Italy implies that relatively ice-free conditions persisted even during glacials and thus, as a terrestrial archive, its sediments can provide a continuous record of environmental change through a full range of climatic boundary conditions. The observations and analyses begun during the 2015 survey strongly suggest that a complex scenario can be constructed for the origin of the cave, the infilling deposits and their evolution. Considering that many sites along the SP consist of karstic or bone breccia deposits with no age constraints and that the chronology of GR has always been considered a reference, redefinition of the stratigraphic scheme proposed by Blanc is a priority. The extraordinary richness of the palaeontological and archaeological evidence from GR is for the first time presented in a critical review that also considers the questions arising from conflicting data.

Grotta Romanelli is a key site for understanding of the Mediterranean Middle-Late Pleistocene regional context and establishing the framework of human presence in the Mediterranean region.

Acknowledgements: The authors are indebted to the Soprintendenza archeologia, belle arti e paesaggio delle province di Brindisi, Lecce e Taranto for the triennial excavation permission 2015-2017 (resp. R. Sardella) (Maria Piccarreta, Salvatore Bianco, Assunta Cocchiaro, Luigi La Rocca, Laura Masiello, Italo Muntoni). "Progetto Grandi Scavi" of Sapienza, University of Rome 2016, 2017 (resp. Raffaele Sardella) is acknowledged for funding. We wish to thank Medica Assunta Orlando (Museo Civico di Paleontologia e Paletnologia, Maglie), Antonio Tagliacozzo and Luca Bondioli

(Museo Nazionale Preistorico ed Etnografico L. Pigorini, Roma), Luciano Bruni, Stefano Grimaldi and Simona Pianese Longo (IsIPU) for their assistance in locating the archaeological and palaeontological material from GR and the opportunity to study it. Many colleagues helped during the 2015 fieldwork: Luca Bellucci, Andrea Billi, Giovanni Gaglianone and Antonella Sciancalepore. Ninì Ciccarese, Toto De Santis, Don Piero Frisullo, Alfonso Capraro and Michele Rizzo for their continuous and precious logistic support. We thank Fabio Bona, Mauro Coltorti, Jacopo Conti, Gianluca Gandini, Biagio Giaccio, Carlo Peretto, Marina Pinna, Simona Rosselli, Enza Spinapolice, Flavia Strani and Gruppo Speleologico Salentino for their useful suggestions and help. Finally, we wish to thank Lars Werdelin and two anonymous referees for comments and suggestions that greatly improved the manuscript.

REFERENCES

- Acanfora M.O. (1967) Figurazioni inedite della Grotta Romanelli. Presentazione preliminare. *Bull. Paletnol. It.*, 76: 7-68.
- Alessio M., Bella F. & Cortesi C. (1964) University of Rome Carbon-14 dates II. Radiocarbon, 6: 77-90.
- Alessio M., Bella F., Bachecchi F. & Cortesi C. (1965) University of Rome Carbon-14 dates III. Radiocarbon, 7: 213-222.
- Bella F., Blanc A.C., Blanc G.A. & Cortesi C. (1958) Una prima datazione con il carbonio 14 della formazione pleistocenica di Grotta Romanelli (Terra d'Otranto). *Quaternaria*, 5: 87-94.
- Bellanca A., Hauser S., Neri R. & Palombo B. (1996) Mineralogy and geochemistry of Terra Rossa soils, western Sicily: insights into heavy metal fractionation and mobility. *Sci. Total Env.*, 193: 57-67.
- Bietti A. (2003) Caratteristiche tecnico-tipologiche del "Romanelliano" di Grotta Romanelli (Castro Marina, Lecce). In: Fabri P., Ingravallo E. & Mangia A. (Eds) - Grotta Romanelli nel centenario della sua scoperta (1900-2000): 91-111, Congedo Editore.
- Blanc G.A. (1920) Grotta Romanelli I. Stratigrafia dei depositi e natura e origine di essi. *Archivio per l'Antropologia e la Etnologia*, 50: 1-39.
- Blanc G.A. (1927) Sulla presenza di *Alca impennis* Linn. nella formazione superiore di Grotta Romanelli in Terra d'Otranto. *Archivio per l'Antropologia e la Etnologia*, 58: 155-186.
- Blanc G.A. (1928) Grotta Romanelli II. Dati ecologici e paletnologici. *Archivio per l'Antropologia e la Etnologia*, 58: 1-49.
- Blanc G.A. (1938) Interpretazione geochimica delle formazioni quaternarie di Grotta Romanelli (Terre d'Otranto). II I complessi colloidali. *Atti della Reale accademia nazionale dei Lincei. Rendiconti della Classe di scienze fisiche, matematiche e naturali*, 28: 75-84.
- Blanc A.C. (1938) Dipinto schematico rinvenuto nel Paleolitico superiore della Grotta Romanelli in Terra d'Otranto. Riv. Antropol., 32: 3-17.
- Blanc A.C. (1940) Nuove manifestazioni d'arte paleolitica superiore nella Grotta Romanelli in Terra d'Otranto. Reale Accademia d'Italia, Rendiconti della Classe di Scienze fisiche,

- matematiche e naturali, 1: 1-11.
- Blanc A.C., Cardini L. & Cassoli P. (1962) Campagna di scavo nella Grotta Romanelli (Lecce). *Quaternaria* 5: 305.
- Blanc G.A & Cortesi C. (1941) Interpretazione geochimica delle formazioni quaternarie di Grotta Romanelli (Terre d'Otranto). III – Le sostanze umiche fossili. *Atti della* Reale accademia nazionale dei Lincei. Rendiconti della Classe di scienze fisiche, matematiche e naturali, 7: 33-55.
- Bosellini A. & Parente M. (1994) The Apulia Platform margin in the Salento Peninsula (southern Italy). *Giorn. Geol.*, 56(2): 167-177.
- Bosellini F.R. & Russo A. (1994) Coral facies across an Oligocene fringing reef (Salento Peninsula, Southern Italy). *Courier Forschung. Senckenberg*, 172: 261-264.
- Bosellini A., Bosellini F.R., Colalongo M.L., Parente M., Russo A. & Vescogni A. (1999) Stratigraphic architecture of the Salento coast from Capo d' Otranto to Santa Maria di Leuca (Apulia, southern Italy). Riv. It. Paleontol. Strat., 105(3): 397-416.
- Bossio A., Mazzei R., Monteforti B. & Salvatorini G. (2005) Stratigrafia del Neogene e Quaternario del Salento sud-orientale (con rilevamento geologico alla scala 1:25.000). *Geologica Romana*, 38: 31-60.
- Botti U. (1874) Sulla scoperta di ossa fossili in Terra d'Otranto. *Bollettino del Regio Comitato Geologico*, 1: 7-8.
- Cardini L. (1963) Presentazione delle industrie musteriane su calcare dei livelli a terre rossa di Grotta Romanelli. *Atti dell'VIII riunione dell'istituto di Preistoria e Protostoria, Trieste,* 43 pp.
- Cardini L. & Biddittu I. (1967) Attività scientifica dell'Istituto Italiano di Paleontologia Umana della sua fondazione. *Quaternaria*, 9: 385-408.
- Cassoli P.F. (1992) Avifauna del Pleistocene Superiore delle Arene Candide, Praia e Grotta Romanelli (Italia). *Quaternaria Nova*, 2: 239-246.
- Cassoli P.F. & Tagliacozzo A. (1997) Butchering and Cooking of Birds in the Palaeolithic Site of Grotta Romanelli (Italy). *Intern. J. Osteoarcheol.*, 7: 303-320.
- Cassoli P.F., Segre A.G. & Segre E. (1979) Evolution morphologique et écologique de la côte de Castro (Pouilles) dans le Pléistocène final. *Colloques internationaux* C.N.R.S., 219: 325-332.
- Cassoli P.F., Gala M. & Tagliacozzo A. (2003) La caccia e l'utilizzo alimentare degli uccelli a grotta Romanelli durante le fasi finale del Pleistocene. In: Fabri P., Ingravallo E. & Mangia A. (Eds) Grotta Romanelli nel centenario della sua scoperta (1900-2000): 91-111, Congedo Editore.
- Ciccarese G. (2000) I graffiti di grotta Romanelli. In: Spelaion, 2000: 146-147. Uniongrafica Corcelli Editrice, Bari.
- Cortesi C. (1958) Studio sedimentologico e geochimico comparativo fra la "terra rossa" pleistocenica di Grotta Romanelli (Terra d'Otranto) e la locale "terra rossa" attuale. *Periodico di Mineralogia*, 27: 353-405.
- Cuerda J. (1987) Moluscos Marinos y Salobres del Pleistoceno Balear. Caja de Baleares 'Sa Nostra', Mallorca, 421 pp.
- Dantoni G. & Nardi N. (1980) La Grotta riparo "Marcello Zei" (Santa Caterina, Nardò). *Studi per l'Ecologia del Quaternario*, 2: 97-119.

- De Santis V. & Caldara M. (2015) The 5.5-4.5 kyr climatic transition as recorded by the sedimentation pattern of coastal deposits of the Apulia region, southern Italy. *The Holocene*, 25(8): 1313-1329.
- Di Stefano G., Petronio C., Sardella R., Savelloni V. & Squazzini E. (1992) Nuove segnalazioni di brecce ossifere nella costa fra Castro Marina e Otranto (Lecce). *Il Quaternario*, 5(1): 3-10.
- Di Stefano G., Petronio C. & Sardella R. (1994) Il significato biocronologico e paleoecologico di alcuni taxa di mammiferi del Plio-Pleistocene dell'Italia centrale. Studi Geologici Camerti, 459-467.
- Doglioni C., Mongelli F. & Pieri P. (1994) The Puglia uplift (SE-Italy): an anomaly in the foreland of the Apenninic subduction due to buckling of a thick continental litosphere. *Tectonics*, 13(5): 1309-1321.
- Douka K. & Spinapolice E.E. (2012) Neanderthal Shell Tool Production: Evidence from Middle Palaeolithic Italy and Greece. *J. World Prehis.*, 25: 45-79.
- Fabbri P.F. (1987) Restes humains retrouvés dans la grotte Romanelli (Lecce, Italie): étude anthropologique. *Bull. mém Soc. anthropol. Paris* 4(4): 219-247.
- Fabri P. (2003) Il popolamento nel Paleolitico Superiore.
 In: Fabri P., Ingravallo E. & Mangia A. (Eds) Grotta
 Romanelli nel centenario della sua scoperta (1900-2000):
 81-90, Congedo Editore.
- Fornaca-Rinaldi G. (1968a) Il metodo 230Th/238U per la datazione di stalattiti e stalagmite. *Boll. Geofis. Teor. Appl.*, 10: 3-14.
- Fornaca-Rinaldi G. (1968b) 230Th/234Th dating of cave concretions. *Earth Plan. Sci. Lett.*, 5: 120-122.
- Fornaca-Rinaldi G. & Radmilli A.M. (1968) Datazione con il metodo 230Th/238U di stalagmiti contenute in depositi musteriani. *Atti Soc. Toscana Sci. Nat.* 75(1): 639-646.
- Frediani A. & Martini F. (2003) L'arte paleolitica di Grotta
 Romanelli. In: Fabri P., Ingravallo E. & Mangia A. (Eds)
 Grotta Romanelli nel centenario della sua scoperta (1900-2000): 69-80, Congedo Editore.
- Funiciello R., Montone P., Parotto M., Salvini F. & Tozzi M. (1991) Geodynamic evolution of an intra-orogenic foreland: the Apulia case history (Italy). *Boll. Soc. Geol.* 110: 419-425.
- Gala M. & Tagliacozzo A. (2010) The avifauna from Late Glacial archaeological sites in Italy: a tentative synthesis.
 In: Prummel W., Zeiler J.T. & Brinkhuizen D.C. (Eds) Birds in Archaeology. Proceedings of the 6h Meeting of the ICAZ. Bird Working Group in Groningen (23.8 27.8.2008). Groningen Archaeol. Studies, 10: 205-218.
- Garavelli C.L., Quagliarella Asciano F. & Vurro F. (1974)
 Mellite di Grotta Romanelli (Otranto). Periodico di Mineralogia, 43: 39-49.
- Giusti M. (1979) La Grotta di Capelvenere a S. Caterina— Nardò (Campagna di scavo 1974). *Studi Ecol. Quaternario*, 1: 19-40.
- Giusti M. (1980) La Grotta di Capelvenere a S. Caterina— Nardò (Campagna di scavo 1975). *Studi Ecol. Quaternario*, 2: 77-85.
- Gliozzi E., Abbazzi L., Argenti P., Azzaroli A., Caloi L.,

- Barbato L. C., Di Stefano G., Esu D., Ficcarelli G., Girotti O., Kotsakis T., Masini F., Mazza P., Mezzabotta C., Palombo M.R., Petronio C., Rook L., Sala B., Sardella R., Zanalda E. & Torre D. (1997) Biochronology of selected mammals, molluscs and ostracods from the Middle Pliocene to the Late Pleistocene in Italy. The state of the art. *Rin. It. Paleontol. Strat.*, 103(3): 369-388.
- Graziosi P. (1932-33) Les gravuers paléolithiques de la Grotte Romanelli (Puglia, Italie). Essai comparatif. *Ipek*: 26-36.
- Graziosi P. (1973) L'arte preistorica in Italia. Sansoni, Firenze.
 Ingravallo E. (2003) La scoperta di Grotta Romanelli nel panorama intellettuale salentino. In: Fabri P., Ingravallo E. & Mangia A. (Eds) - Grotta Romanelli nel centenario della sua scoperta (1900-2000): 11-16, Congedo Editore.
- Lambeck K., Antonioli F., Purcell A. & Silenzi S. (2004) Sealevel change along the Italian coast for the past 10,000 yr. *Quatern.Sci. Rev.*, 23(14): 1567-1598.
- Laplace G. (1966) Recherches sur l'origine et l'évolution des complexes leptolithique. Ecole Française de Rome, Melanges d'Arch. Et Prehistoire, De Boccard, Paris, 586 pp.
- Lazzari A. (1955) Segnalazione di un livello di pomice in Grotta Romanelli, presso Castro (prov. Lecce). *Bollettino della Società dei Naturalisti di Napoli*, 64: 83-93.
- Masini F., Sala B., Ambrosetti P., Azzaroli A., Ficcarelli G., Kotsakis T., Rook L. & Torre D. (1990) - Mammalian faunas of selected Villafranchian and Galerian localities. In INQUA SEQS, Subcomission for European Quaternary Stratigraphy, Cromer Symposium, Norwich.
- Mastronuzzi G., Quinif Y., Sansò P. & Selleri G. (2007) Middle-Late Pleistocene polycyclic evolution of a stable coastal area (southern Apulia, Italy). *Geomorphology*, 86(3): 393-408.
- Molari C. (2003) Alcune considerazioni sull'industria ossea di Grotta Romanelli (Castro-Le). In: Fabri P., Ingravallo E. & Mangia A. (Eds) - Grotta Romanelli nel centenario della sua scoperta (1900-2000): 59-68, Congedo Editore.
- Moresi M. & Mongelli G. (1988) The relation between the terra rossa and the carbonate-free residue of the underlying limestones and dolostones of Apulia, Italy. *Clay Minerals*, 23: 439-446.
- Mussi M. (2002) Earliest Italy: An Overview of the Italian Palaeolithic and Mesolithic. Interdisciplinary contributions to Archaeology, Springer, 402 pp.
- Mussi M. & De Marco A. (2008) A Gönnersdorf-style engraving in the parietal art of Grotta Romanelli (Apulia, southern Italy). *Mitt. Gesell. Urgeschichte*, 17: 97-104.
- Narcisi B. (2000) Late eolian deposition in Central Italy. *Quaternary Res.*, 54: 246-252.
- Palma di Cesnola A. (1966a) Gli scavi nella Grotta del Cavallo (Lecce) durante il 1966. *Riv. Sci. Preistoriche*, 21: 290–302.
- Palma di Cesnola A. (1966b) Il Paleolitico superiore arcaico (facies uluzziana) della Grotta del Cavallo, Lecce (continuazione). *Riv. Sci. Preistoriche*, 21: 3-59.
- Palma di Cesnola A. (1967). Il Paleolitico della Puglia. *Memorie del Museo Civico di Storia Naturale di Verona*, 25: 1-84.
- Palma di Cesnola A. (2003) La fine del Paleolitico nel Salento. In: Fabri P., Ingravallo E. & Mangia A. (Eds) - Grotta

- Romanelli nel centenario della sua scoperta (1900-2000): 39-42, Congedo Editore.
- Palma di Cesnola A., Bietti A. & Galiberti A. (1983) -L'Epigravettien évolué et final dans les Pouilles. *Riv. Sci. Preistoriche*, 38: 267-300.
- Pandolfi L., Boscato P., Crezzini J., Gatta M., Moroni A., Rolfo M. & Tagliacozzo A. (2017). Late Pleistocene last occurrence of the narrow-nosed rhinoceros Stephanorhinus hemitoechus (Mammalian, Perissodactyla) in Italy. Riv. It. Paleontol. Strat., 123(2): 177-192.
- Pandolfi L. & Tagliacozzo A. (2013) Earliest occurrence of woolly rhino (*Coelodonta antiquitatis*) in Italy (Late Pleistocene, Grotta Romanelli site). *Riv. It. Paleontol. Strat.*, 119(1): 125-129.
- Parente M. (1994) A revised stratigraphy of the Upper Cretaceous to Oligocene units from southeastern Salento (Apulia, southern Italy). *Boll. Soc. Paleontol. It.*, 33: 155-170.
- Piperno M. (1974) L'industria musteriana su calcare di Grotta Romanelli (Otranto). *Mem. Ist. It. Paleontol. Umana*, 2: 69-90
- Romagnoli F., Martini F. & Sarti L. (2014) Neanderthal use of *Callista chione* shells as raw material for retouched tools in south-east Italy: analysis of Grotta del Cavallo Layer L assemblage with a new methodology. *J. Archeol. Method Theory*, 22(4): 1007-1037.
- Sala B., Masini F., Ficcarelli G., Rook L. & Torre D. (1992)
 Mammal dispersal events in the Middle and Late Pleistocene of Italy and Western Europe. *Courier Forschung. Senckenberg*, 153: 59-68.
- Santaloia F., Zuffianò L.E., Palladino G.P., Limoni P., Liotta D., Minissale A., Brogi A. & Polemio M. (2016) Coastal thermal springs in a foreland setting: The Santa Cesarea Terme system (Italy). *Geothermics*, 64: 344-361.
- Sarti L., Boscato P. & Monaco M.L. (1998) Il Musteriano finale di Grotta del Cavallo nel Salento: studio preliminare. *Origini: Preistoria e protostoria delle civiltà antiche,* 22: 45-110.
- Sarti L., Boscato P., Martini F. & Spagnoletti A.P. (2002) Il Musteriano di Grotta del Cavallo-strati H e I: studio preliminare. *Riv. sci. preistoriche*, 52: 21-109.
- Sardella R., Bertè F.D., Iurino D.A., Cherin M. & Tagliacozzo A. (2014) The wolf from Grotta Romanelli (Apulia, Italy) and its implications in the evolutionary history of Canis lupus in the Late Pleistocene of Southern Italy. *Quaternary Intern.*, 328: 179-195.
- Selicato F., Calderazzi A. & Reina A. (2007) Attività finalizzate alla redazione del Piano Regionale delle Coste (P.R.C.) della regione Puglia. Internal Technical report for Regione Puglia, all. 2, 356 pp.
- Spennato A.G. (1981) I livelli protoaurignaziani della grotta di Serra Cicora (Nardò-Lecce). *Studi per l'Ecologia del Quaternario*, 3: 61-76.
- Spinapolice E. (2008) Technologie lithique et circulation des matières premières au Paléolithique moyen dans le Salento (Pouilles, Italie méridionale): perspectives comportementales. Doctoral dissertation, Sapienza Università di Roma and Université de Bordeaux 1,

Rome/Bordeaux, 480 pp.

- Stasi P.E. & Regalia E. (1904) Grotta Romanelli stazione con faune interglaciali calde e di steppa. Nota preventiva. *Soc. It. Antropol.*, 1: 17-81.
- Tagliacozzo A. (2003) Archeozoologia dei livelli dell'Epigravettiano finale di Grotta Romanelli (Castro, Lecce) strategie di caccia ed economia di sussistenza. In: Fabri P., Ingravallo E. & Mangia A. (Eds) Grotta Romanelli nel centenario della sua scoperta (1900-2000): 169-216, Congedo Editore.
- Tagliacozzo A. & Gala M. (2000) Sfruttamento e Macellazione degli Anseriformi nel giacimento dell'Epigravettiano finale di Grotta Romanelli (Le). *Atti del 2º Convegno Nazionale di Archezoologia*: 151-166.
- Tagliacozzo A. & Gala M. (2001) Exploitation of

- Anseriformes at two Upper Palaeolithic sites in Southern Italy: Grotta Romanelli (Lecce, Apulia) and Grotta del Santuario della Madonna a Praia a Mare (Cosenza, Calabria). In: *Proceedings of the 4th Meeting of the ICAZ Bird Working Group*: 11-15, Krakow, Poland.
- Taschini M. & Bietti A. (1972) Quelques remarques typologiques sur les "pointes" du Paléolithique supérieur de la Grotte Romanelli (Castro-Marina, Lecce, Italie). *Quaternaria*, 16: 271-286.
- Torres De T., Ortiz J.E., Arribas I., Delgado A., Julià R. & Martin-Rubì J.A. (2010) Geochemistry of *Persististrombus latus* Gmelin from the Pleistocene Iberian Mediterranean realm. *Lethaia*, 43: 149-163.
- Vogel J.C. & Waterbolk H.T (1963) Groningen Radiocarbon Dates IV. Radiocarbon, 5: 63-202.