

Journal of Geoscience,

Engineering, Environment, and Technology Vol 04 No 01 2019

RESEARCH ARTICLE

# Saltwater Intrusion Zone Mapping on Shallow Groundwater Aquifer in Selat Baru, Bengkalis Island, Indonesia

Dewandra Bagus Eka Putra<sup>1,\*</sup>, Yuniarti Yuskar<sup>1</sup>, Husnul Kausarian<sup>1</sup>, Wan Zuhairi Wan Yaacob<sup>2</sup>, Mohamad Sapari Dwi Hadian<sup>3</sup>

<sup>1</sup> Department of Geological Engineering, Faculty of Engineering, Universitas Islam Riau

<sup>2</sup> Department of Geology, Universiti Kebangsaan Malaysia <sup>3</sup> Laboratory Hydrogeology and Environmental Geology, Faculty of Geological Engineering, Universitas Padjadjaran

\* Corresponding author : dewandra.bagus@eng.uir.ac.id Tel.:+62-819-5954-3306 Received: Jan 1, 2019; Accepted: Feb 1, 2019. DOI: 10.25299/jgeet.2019.4.1.2672

#### Abstract

Saltwater intrusion becomes a common problem in coastal area. Northern coast of Bengkalis Island in Riau, Indonesia that contiguously to Malacca Strait is experiencing the problem particularly in Selat Baru area which considered as developing area and most of the people live close to the sea. Dug well is the main source of groundwater that had been used by the population in Selat Baru and as the increasing of land occupation, the demand of clean water is rising up followed by the number of dug well. A study of groundwater monitoring was conducted to identify the zone of saltwater intrusion. Field observation had done by measuring the water level and physical parameters of groundwater such as taste, pH, electrical conductivity (EC) and total dissolved solid (TDS) from 110 existing dug wells. Some conus feature had found from groundwater elevation map which indicated lower water level caused by excessive groundwater pumping. Generally, pH shows values from 6-8 that was still in range of water quality standard, but there are 20 wells (18%) that have pH below the water quality standard (slightly acidic water). Similar pattern had been observed from Electrical Conductivity (EC) and Total Dissolved Solid (TDS) map, higher value of EC and TDS was dominant in the northern part of study area and lower value in the south. Groundwater taste map also revealed the identical condition with EC and TDS map which dominated by brackish and saline water in the northern part. Therefore, the study area had been divided into two zones of groundwater saline water zone possibly caused by the saltwater intrusion in the northern part.

Keywords: Coastal groundwater, groundwater quality monitoring, saltwater intrusion, groundwater physical parameters

# 1. Introduction

Groundwater is an essential and valuable water resource in many developing countries (Taufiq et al., 2018), the number of societies facing water shortages is increasing as the level of the groundwater table decreases as a consequence of excessive usage and the level of pollution of surface and groundwater resources increases due to environmental impacts. For this reason, there have been many studies on water quality in various parts of the world ((Gültekin et al., 2013); (Srivastva et al., 1988); (Baykal et al., 2000); (Mladenov et al., 2007); (Jaji et al., 2007); (Tayfur et al., 2013)). There are many benefits of groundwater for the survival of living beings. Present land use activities had large contribution for the change of water quality (Karanam et al., 2019). For humans the groundwater used to meet daily needs. Intensive irrigated agriculture substantially modifies the hydrological cycle and often has major environmental impacts (Foster et al., 2018). During recent decades, the agricultural exploitation of water has been strongly reinforced, causing an over-pumping of the

groundwater resources accompanied by an intrusion of seawater (Chabaane et al., 2018).

Groundwater is the main source of drinking water for the people of Indonesia (Sapari et al., 2017). Saltwater intrusion became an important issue in coastal region because it can affect the freshwater quality in surrounding areas (Putra et al., 2017). Climate change-induced sea level rise on multiobjective saltwater intrusion management strategies in coastal aguifers (Kumar and Bithin, 2018) (Hamed et al., 2018). The salinity of water resources is an important problem that the world population suffers. This salinity has been studied intensively during the past decades, particularly in coastal aquifers (Bahir et al., 2018).

In environmental management, at first the human relationship with the environment running in a spirit of harmony that humans become an integral part of nature so that its behavior in tune and in harmony with the rhythms of nature and nature conservation in these conditions can be maintained (Suhartono et al., 2015). The use of Natural Resources was massive and uncontrolled and ignore the environmental equilibrium will result in a variety of negative effects will be felt in relatively quick time in both the acute and the condition of chronic conditions in the long term. Environmental damage in coastal areas triggered by ecological conditions of coastal areas that can meet the economic needs of human beings through some important activities such as industry, fisheries and services

#### 2. Study Area

Selat Baru is a small area located in the northern coast of Bengkalis Island, Riau, Indonesia and contiguously to Malacca Strait. The Strait of Malacca is located between the east coast of Sumatra Island in Indonesia and the west coast of Peninsular Malaysia, and is linked with the Strait of Singapore at its southeast end ((Thia-eng et al., 2000); (Yuskar et al., 2018)). The study area was found to have brackish water in its river owing to a certain amount of salt water mixing ((Putra et al., 2017); (Putra and Yuskar, 2016)). The study was initiated from the result of water quality analysis in the western area of Bantan Tua, Jangkanng and Deluk village which adjacent directly to Selat Baru Village (Fig. 1).

The people of Selat Baru area, use groundwater for domestic purpose. They normally get their water supply from the shallow aquifer through traditional hand-dug wells as well as from the surrounding rivers. Even though, there is no official report about saltwater intrusion but it is very important to have proper planning and management of the groundwater exploitation in the coastal area of north Bengkalis island especially Selat Baru Village. The effect of an excessive withdrawal, especially during dry season, must be taken into account in order to avoid risk of saltwater intrusion into the groundwater aquifers (Samsudin et al., 1997).

Stratigraphy of the study area (Fig.2) are composed of rocks that include surface deposits which are Young Superficial Deposit (Qh), and Older Superficial Deposit (Qp) (Cameron, 1983). Young Superficial Deposit consists of clays, silts, clean gravel, vegetation rafts, peat swamps and Older Superficial Deposits consist of clays, silts, clayey gravels, vegetation rafts (Yuskar et al., 2018).

# 3. Methodology

The research had been conducted by measuring 110 dug wells in Selat Baru beach and the surrounding area. Shallow groundwater depth measured using manual and simple tools such as rope, stone and tape rule. Elevation and coordinate of each dug well position had been acquired using GPS. The physical parameters of water samples measured in the field are color, taste, temperature, pH, electrical conductivity (EC) and total dissolved solid (TDS). Those parameters divined using YSI Pro-1030 Water Quality Instrument.



Fig. 1. Location of study area, Selat Baru Area and Surrounding Bengkalis Island Riau – Indonesia (Source: Google Earth 2018).

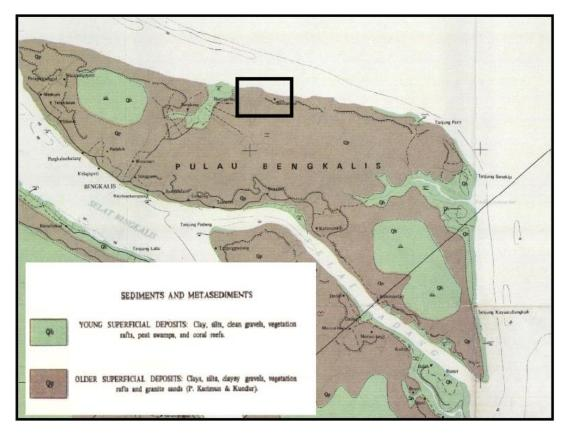


Fig. 2. Regional geological map of study area.

# 4. Result and Discussion

The data of each dug well being processed to produce shallow groundwater isopach map (Fig. 3), EC and TDS map (Fig. 4 & 5) and groundwater taste map (Fig. 6). Physical parameters such as temperature, pH, EC, and TDS had been used as a comparison to water quality assessment.

#### 4.1 Groundwater Contour Map

Groundwater contour isopach map had been produced from the measuring the elevation of groundwater level in each well. Groundwater elevation is in range from 0.5-13.35 m.a.s.l. Groundwater elevation map shows some conus feature (A, B, D, D and E) that indicating deeper water level possibility caused by the excessive use of groundwater (Fig. 3).

# 4.2 pH and Temperature

In general, pH condition of groundwater is in normal value, in range of 6-8 and average 6.84. Only 20 wells (18%) that have pH value below the water quality standard (slightly acidic type of water).

The temperature of groundwater also shows the normal value with average  $27.26^{\circ}$ C and in range of 25.7- $30.6^{\circ}$ C which meet the values of water quality standard.

# 4.3 Electrical Conductivity (EC) and Total Dissolved Solid (TDS)

EC and TDS values show similar pattern (Fig.4 and 5), dominated by higher in the northern part of the study area and lower in the south. EC has average value

of 1500.3µS/m and in range of 125.8-11485µS/m while TDS has average value of 947.93mg/L and in range of 76.5-7214mg/L. Those value represented by the taste of groundwater that more saline in the northern wells.

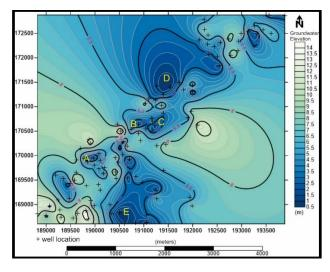


Fig. 3. Groundwater elevation map shows the occurrence of some conus features that indicated by dark blue color (A, B, C, D and E).

From the map, freshwater was shown by bright and dark green color (TDS 0-2000mg/L; EC 0-1000 $\mu$ S/m) and brackish water shown yellow and brown color (TDS 2000-4000mg/L; EC 1000-7000  $\mu$ S/m), and saline water shown by blue color (TDS >4000mgl/L; EC >7000  $\mu$ S/m).

#### 4.4 Groundwater Taste Map

Groundwater taste map shows the majority of water in the research are is freshwater (Fig. 6). However, in the northern area, the groundwater taste had become more saline towards the coastline. In total, 24 wells had brackish taste water (21.8%), four wells had salty taste water (3.6%) and the remaining 82 wells

had tasteless water (74.6%). Several wells in the central part of the study area around the conus A and E (SBD 10, 32 and 33) have brackish water and proven by the EC and TDS value of the water (consecutively 3993 $\mu$ S/m & 2517mg/L; 4449 $\mu$ S/m & 2752mg/L; 1594 $\mu$ S/m & 1002mg/L), those areas interpreted as the area that suffered from intrusion event due to excessive use of groundwater.

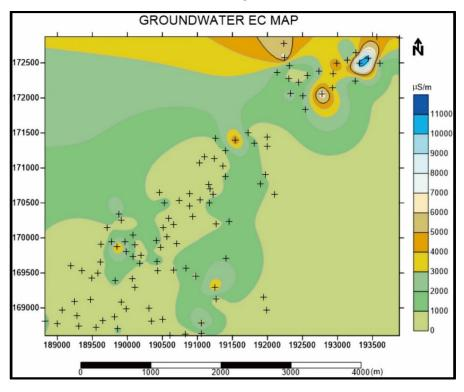


Fig. 4. Groundwater EC map that shown higher value in the northern part and lower value in southern part with several locations in central part have high value.

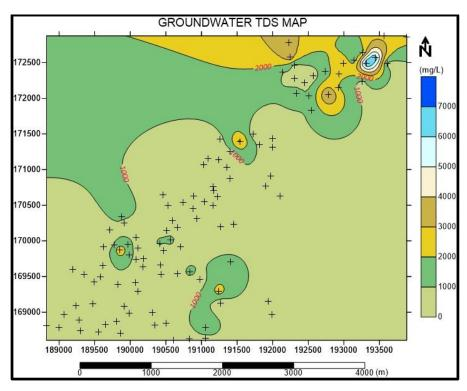


Fig. 5. Groundwater TDS map that shown similar pattern to groundwater EC map.

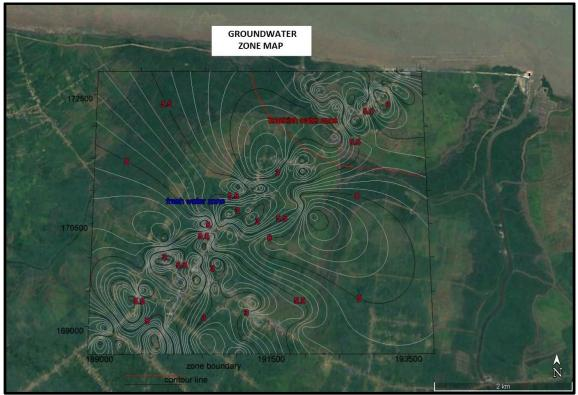


Fig. 6. Groundwater taste map that divided the groundwater zone into two, brackish water zone in the north and freshwater zone in the south.

#### 5. Conclusion

In conclusion, the study area was divided into two zones of groundwater, brackish water zone possibly caused by the saltwater intrusion in the northern part and freshwater zone from the center to the southern part. Some wells in the southern part had higher EC-TDS value and located in the conus feature regions; this might be a result of saltwater intrusion that reached those areas. However, advance study needs to be carried out to ensure the impact of saltwater intrusion to the groundwater and to determine the subsurface saltwater-freshwater boundary in study area.

# Acknowledgment

Thank you to Aldila and Anang Putranto that help authors to collect the field data and to Lembaga Penelitian dan Pengabdian Masyarakat (LPPM) Universitas Islam Riau for the research funding.

#### References

- Bahir, M., Ouhamdouch, S., Carreira, P.M., 2018. Geochemical and isotopic approach to decrypt the groundwater salinization origin of coastal aquifers from semi-arid areas (Essaouira basin, Western Morocco). Environ. Earth Sci. 77, 485. https://doi.org/10.1007/s12665-018-7663-4
- Baykal, B., Tanik, A., Gonenc, I., 2000. Water Quality in Drinking Water Reservoirs of a Megacity, Istanbul. Environ. Manage. 26, 607–614.
- Cameron, N.R., 1983. The Stratigraphy of The Sihapas Formation in the Northwest of the Central Sumatra Basin. Indonesia. Pet. Assoc. Proc. 12th Annu. Conv. Jakarta, 1983 I, 43–66.

- Chabaane, A., Redhaounia, B., Gabtni, H., Amiri, A., 2018. Contribution of geophysics to geometric characterization of freshwater-saltwater interface in the Maâmoura region (NE Tunisia). Euro-Mediterranean J. Environ. Integr. 3, 26. https://doi.org/10.1007/s41207-018-0068-7
- Foster, S., Pulido-Bosch, A., Vallejos, Á., Molina, L., Llop, A., MacDonald, A.M., 2018. Impact of irrigated agriculture on groundwater-recharge salinity: a major sustainability concern in semi-arid regions. Hydrogeol. J. https://doi.org/10.1007/s10040-018-1830-2
- Gültekin, F., Firat Ersoy, A., Hatipoglu, E., Celep, S., 2013. Quality assessment of surface and groundwater in Solakli Basin (Trabzon, Turkey). Bull. Eng. Geol. Environ. 72, 213–224. https://doi.org/10.1007/s10064-013-0467-6
- Hamed, Y., Hadji, R., Redhaounia, B., Zighmi, K., Bâali, F., El Gayar, A., 2018. Climate impact on surface and groundwater in North Africa: a global synthesis of findings and recommendations. Euro-Mediterranean J. Environ. Integr. 3, 25. https://doi.org/10.1007/s41207-018-0067-8
- Jaji, M., Bamgbose, O., Odukova, O., Arowolo, T.A., 2007. Water Quality Assessment of Ogun River, South West Nigeria. Environ. Monit. Assess. 133, 473–482.
- Karanam, H., Gummapu, J., Venkateswara Rao, V., 2019. Integrated Methodology for Delineation of Salt-Water and Fresh Water Interface Between Kolleru Lake and Bay of Bengal Coast, Andhra Pradesh, India, in: Rao, P.J., Rao, K.N., Kubo, S. (Eds.), Proceedings of International Conference on Remote Sensing for Disaster Management. Springer International Publishing, Cham, 503–513.
- Kumar, R.D., Bithin, D., 2018. Influence of Sea Level Rise on Multiobjective Management of Saltwater Intrusion in Coastal Aquifers. J. Hydrol. Eng. 23, 4018035. https://doi.org/10.1061/(ASCE)HE.1943-5584.0001680
- Mladenov, N., Strzepek, K., Serumola, O., 2007. Water Quality

Assessment and Modeling of an Effluent-Dominated Stream, The Notwane River, Botswana. Environ. Monit. Assess. 133, 473-482.

- Putra, D.B.E., Yuskar, Y., 2016. Shallow Groundwater Mapping and Saltwater Intrusion Analysis in Bantan Tua Village, Bengkalis Regency, Riau Province. Proceeding Semin. Nas. Ke-3, Fak. Tek. Geol. Univ. Padjadjaran Vol 3, 1.11.
- Yuskar, Y., Hadian, M.S.D., Putra, D.B.E., 2017. HYDROGEOLOGY ASSESSMENT USING PHYSICAL PARAMETER IN BENGKALIS RIAU. Proc. 2nd Join Conf. Utsunomiya Univ. Univ. Padjadjaran 274-279.
- Samsudin, A.R., Hamzah, U., Rafek, G., 1997. Salinity study of coastal groundwater aquifers in north Kelantan, Malaysia. Annu. Geol. Conf. '97.
- Sapari, M., Hadian, D., Waliyana, T.Y., Sulaksana, N., Eka, D.B., Yuskar, Y., 2017. Hydro chemistry and Characteristics of Groundwater: Case Study Water Contamination at Citarum River Upstream. J. Geosci. Eng. Environ. Technol. 02. 268-271.
- Srivastva, R., Fargi, W., Sai, V., Mathur, K.C., 1988. Water Quality Along the Sone River Polluted by the Orient Paper Mill. Water Air Pollut. 39, 75-80.
- Suhartono, E., Purwanto, P., Suripin, S., 2015. Seawater Intrusion Modeling on Groundwater Confined Aquifer in Semarang. Procedia Environ. Sci. 23, 110-115. https://doi.org/10.1016/j.proenv.2015.01.017
- Taufiq, A., Hosono, T., Ide, K., Kagabu, M., Iskandar, I., Effendi, A.J., Hutasoit, L.M., Shimada, J., 2018, Correction to: Impact of excessive groundwater pumping on

rejuvenation processes in the Bandung basin (Indonesia) as determined by hydrogeochemistry and modeling (Hydrogeology Journal, (2018), 26, 4, (1263-1279), 10.1007/s10040-017-1696-8). Hydrogeol. J. 26, 1281-1284. https://doi.org/10.1007/s10040-018-1728-Ζ

- Tayfur, G., Kirer, T., Baba, A., 2013. Groundwater Quality and Hydrochemical Properties of Torbah Region, Izmir, Turkey. Environ. Monit. Assess. 72, 213-224. https://doi.org/10.1007/s10661-007-0068-6
- Thia-eng, C., Gorre, I.R.L., Ross, S.A., Regina, S., 2000. The Malacca Straits 41.
- Yuskar, Y., Choanji, T., EP, D.B., Suryadi, A., Ramsof, R.A., 2018. Coastal Deposit Characteristic Influenced by Terrestrial Organic Matter and Its Sedimentary Structure at Jangkang Beach, Bengkalis District, Riau Province-Indonesia BT - Proceedings of the Second International Conference on the Future of ASEAN (ICoFA) 201. Proc. Second Int. Conf. Futur. ASEAN 2017 2, 909-916. https://doi.org/ttps://doi.org/10.1007/978-981-10-8471-3 90

 $\bigcirc$   $\bigcirc$ (cc) BY SA

© 2019 Journal of Geoscience, Engineering, Environment and Technology. All rights reserved. This is an open access article distributed under the terms of the CC BY-SA License (http://creativecommons.org/licenses/by-sa/4.0/).