



EVALUATION OF MEXA DAM WATER QUALITY IN EL TARF REGION (EXTREME NORTH-EAST ALGERIA)

*Samira GHEID¹, Sofia BAHROUN², Amina BENABDALLAH², Abdelhak GHEID³

¹ Department of biology, Faculty of Life and Natural Sciences, University of Chadli Bendjedid, El-Tarf, 36000, Algeria. <u>samiragheid@yahoo.fr</u>

² BPE Laboratory, Faculty of Life and Natural Sciences, University of Chadli Bendjedid, BP 73, El-Tarf, 36000, Algeria. <u>sofiabahroun@gmail.com</u>, <u>benabdallahamina@hotmail.fr</u>

³ Water and environment science and technology laboratory, Faculty of Life and Natural Sciences, University of Mohamed-Cherif Messaadia, Souk Ahras, 41000. Algeria. <u>hakgheid@yahoo.fr</u>

*Corresponding author

Received 8th June 2021, accepted 29th September 2021

Abstract: The water is a precious natural resource and vital for the living beings, the increasing water demand for irrigation or feeding, have made necessary the construction of a great number of dams that require an excellent physicochemical quality. The objective of our work is to evaluate the seasonal water quality of Mexa dam (Eastern Algeria) during four years 2016, 2017, 2018 and 2019. The present work aims to establish a physicochemical characterization to determine the parameters affecting the water quality, such as temperature, conductivity, turbidity, Hydrometric title, salinity, complete alkalimetric title, calcium, magnesium, bicarbonate, chloride, iron, pH, dry residue (DR), organic matter (OM), nitrate, nitrite, ammonium, biological oxygen demand (BOD₅) and chemical oxygen demand (COD). The results of the water physico-chemical analyses of this dam show that the majority of the obtained values are in conformity with standards, thus the water can directly be used for irrigation. According to NAHR grid, the water quality records of Mexa dam show a medium quality for the majority of the studied parameters. The level of nitrogenous matter (NH₄⁺, NO₂⁻) in the water is high during 2016 and 2017, this pollution is caused by the oxidation of nitrogenous organic matter.

Keywords: Mexa dam, Eastern Algeria, physicochemical parameters, irrigation water, drinking water.

1. Introduction

Water is a raw resource, partially renewable, like air, it is considered vital to human life. It is one of the main factors in the organization and development of territories [1]. The protection of water resources is one of the most important concerns of any environmental policy [2], it is a strategic global investment that should essentially be managed within the framework of a sustainable development policy [3]. In Algeria, water is an precious increasingly resource, the competition between agriculture, industry and daily population uses accessing to a limited water supplies is already affecting the development efforts of many countries [4]. Important investments have been made in the construction of the dams, especially in the eastern part of the country. Dams offer many benefits to our society, such as the provision of drinking and irrigation water [5]. However, these surface waters are sensitive to all kinds of pollution and are often of bad quality [6]. They may contain significant amounts of natural organic matter such as humic substances, but also other compounds from various pollutant wastes or intensive agricultural practices [7]. These events, able to affect the water quality, require a rigorous control

of the systems, which is of great interest to ensure the correct performance of these systems. Hence, this work aims to evaluate the quality of Mexa dam water located in El Tarf province (North-East of Algeria), based on the monitoring of physicochemical parameters for both seasons (rainy and dry), during four years (from 2016 till 2019).

2. Materials and Methods

The studied area concerns the Mexa dam, located in the municipality of Bougous near the Algerian-Tunisian border, 8 km from the chief town of El Tarf municipality, and 71 km from Annaba city by the national road N°44 [8].

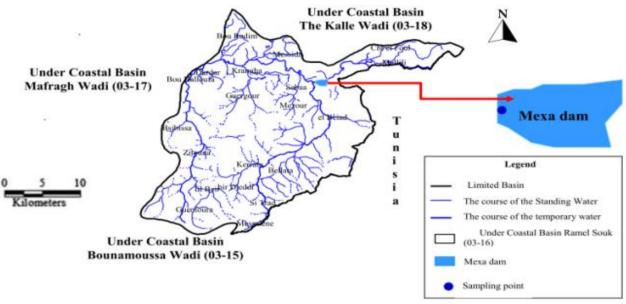


Fig. 1. Geographical location of the Maxa dam [8].

The region has a great agricultural vocation, farming sector provides most of permanent and seasonal jobs [9], it is characterized by a wide variety of cultures (citrus, pear, pomegranate, medlar and quince trees, sorghum, melon, watermelon, and other vegetables) [10]. Industry, *sensu stricto*, is mainly inexistent in the basin, as well as in the whole province [11].

Sampling:

Sampling campaigns of Mexa dam waters were conducted for a period of four years (2016, 2017, 2018, and 2019), by monthly sampling for each year. The survey was conducted on the raw water from the dam site [12-13].

Surface water samples were collected directly with polyethylene bottles, by sampling at a depth of 15-30 cm from the water surface, avoiding edge effects (oxygenation too close to the surface, solid matter suspension too close to the bottom), facing the water current. The samples were kept at a temperature of 4°C. Chemical analyses were conducted in the laboratory where the major elements analyses were performed on the filtered samples [14].

Table 1. The different methods used for physicochemical parameters

Analysis	Parameters	Methods	
In situ	pH,	Electro-metric method with combined electrode	
analysis	temperature,		
(physical	electrical		
parameters)	conductivity,		
	turbidity and		
	dissolved		
	oxygen		
<i>In vitro</i> analysis (chemical parameters)	Hydrometric	Volumetric method	
	title	Volumetric method	
	Full		
	Alkalimetric	Flame spectrometer	
	title		
	Calcium and	Spectrometric	
	Magnesium	method	
	Iron	Volumetric method	
	Bicarbonate	Mohr method	
	Chloride	Flame spectrometer	
	Ammonium,	[15].	
	Nitrite, Nitrate,	Spectrometric	
	Phosphate	method	
	BOD ₅ , COD	Measured using an	
		OxiTop IS12	

Dam water quality measurement

The study focused on the *in situ* measurement of pH and dissolved oxygen

with the determination of other elements in the laboratory (dry residue, OM, BOD₅, COD, PO_4^{3-} , NO_2^{-} , NH_4^+ and NO_3^{-}).

The assessment of water quality is based on the comparison of various analyzed chemical elements (often called parameters) to standards or thresholds (Table 2). All the threshold values for the considered parameters constitute a quality grid, through which it would be possible to assign a quality class to the dam water [16-17]. For a better illustration of the different water pollution levels, we have assigned a color to each class according to the grid used by the NAHR (National Agency of Hydraulic Resources):

- The class of good water quality is represented in blue.
- The class of medium water quality is represented in green.
- The class of bad water quality is represented in yellow
- The class of very bad water quality is represented in red.

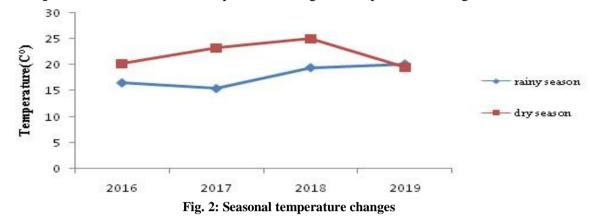
Table 2.

Parameters	Unit	Quality Scales			
		Good	Medium	Bad	Very bad
pH		6.5 - 8.5	6.5 - 8.5	8.5 - 9	>9 et <6.5
Dissolved O ₂	%	100 - 90	90 - 50	50 - 30	< 30
Ammonium NH4 ⁺	mg/l	0 - 0.01	0.01 - 0.1	0.1 - 3	> 3
Nitrate NO ₃	mg/l	< 10	10 - 20	20 - 40	> 40
Nitrite NO ₂	mg/l	0 - 0.01	0.01 - 0.1	0.1 - 3	> 3
BOD ₅	mg/l	< 5	5 - 10	10 - 15	> 15
COD	mg/l	< 20	20 - 40	40 - 50	> 50
PO ₄ -3	mg/l	0 - 0.01	0.01 - 0.1	0.1 - 3	> 3
ОМ	mg/l	< 5	5 - 10	10 - 15	> 15
DR	mg/l	300 - 1000	1000 - 1200	1200 - 1600	> 1600

Water quality grid approved by NAHR (the National Agency of Hydraulic Resources).

3. Results and Discussion

The temperature: The seasonal temperature changes are represented in figure 2.



These findings indicate that temperature degrees vary with the seasons, the highest values observed during the dry season and the lowest ones were recorded during the rainy season, which does not exceed the standards of potability during the four years (2016, 2017, 2018 and 2019) [18]. The recorded temperature reached the maximum value in 2018, with an average of 25°C during the dry season and its lowest point in 2017 with an average of 15,46°C, during the rainy season (Fig. 2). According to [8], the water temperature of Mexa dam fluctuated between 10°C, in the **The Electrical Conductivity (EC)**

rainy season, and 30°C in the dry season, from 2010 to 2012; hence this variation is mainly seasonal. These results are close to those recorded by [6], at the dam of Foum El-Khanga (Souk Ahras, Algeria), and remain lower than those reported by [19], at the Sidi Chahed dam (Morocco). The value of this parameter is generally influenced by the ambient temperature [20]. It obviously varies according to the season, the geological nature and the depth of the water (even superficial or deep water) [21].

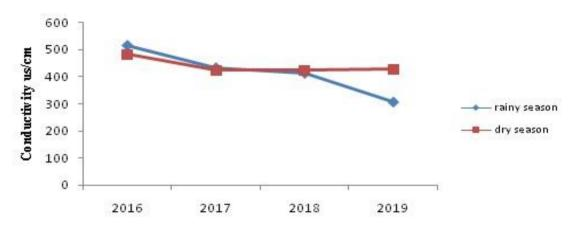


Fig. 3: Seasonal electrical conductivity changes.

According to the results obtained from the raw water conductivity of Mexa dam measured during the period (2016-2017-2018-2019), varied from 308 μ s/cm to 515 μ s/cm (Fig. 3). We noticed that all the conductivity values recorded during these years are lower than that given by the Algerian standard of potability, fixed at 2800 μ S/cm [18]. In addition, the conductivity variation is caused by the presence of ions in the medium, which are mobile in an electric field [15]. This

The turbidity:

mobility depends on the nature of the dissolved ions and on their concentrations. Usually, electrical conductivity increases with the solution ion concentration and temperature [22]. Our findings are consistent with those obtained by [23], at the Mexa and Cheffia dam, however these values are significantly inferior to those recorded by [6], at the Foum El-Khanga dam (Souk Ahras, Algeria), and by [24], at the Bir M'chergua dam (Tunisia)

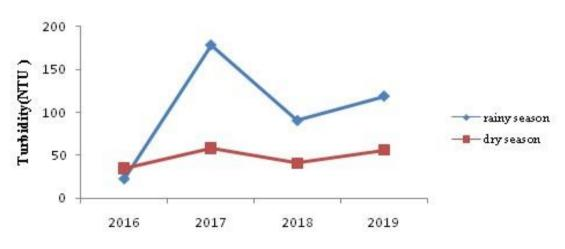


Fig. 4. Seasonal turbidity changes.

These results exceed the Algerian standards with an average of 178.56 NTU (Fig. 4), during the rainy season in 2016, since the studied dam is located in a very densely wooded area with a high vegetation cover, which increases the values of turbidity. In this case, the elevation could be mainly of organic nature, and may therefore induce a significant increase in the chlorine amounts during dam water treatment. The obtained results are comparable to those performed by [25], at the Mexa and Cheffia dams.

During the dry season, turbidity is low compared to the rainy season, where the inflow of runoff increases the turbidity of water [26]. The latter is caused by the presence of suspended matter such as mineral substances (sand, clays or silts), organic matter (decomposed plants, suspended plankton). The evaluation of these matters abundance measures its degree of turbidity [27].

Hydrometric title: HT

The Hydrometric title values of water are expressed in mg/l of CaCO₃, the lowest rates are recorded in 2017, during the dry season and in 2018, during the rainy season, in the investigated waters.

This parameter presents a great variation, it decreases in dry period and increases in rainy one, this variation could be related to the lithological nature of the aquifer formation, particularly to its composition in terms of magnesium and calcium [28-

29]. The Hydrometric title of natural water depends on the geological structure of the

crossed soils [30].

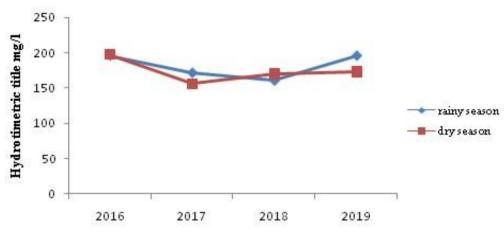
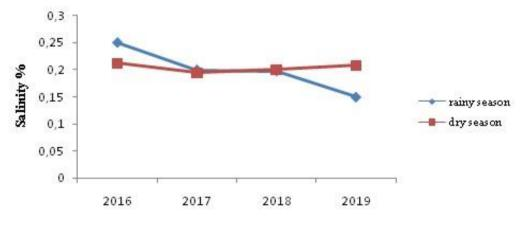
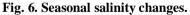


Fig. 5. Seasonal Hydrometric title changes.

Salinity: Salinity measurements revealed values ranging from 0.15% recorded in 2019, to 0.25% in 2016, for the rainy season (Fig. 6). These values are lower than that required by the Algerian standard of 1.5% [18]. This salinity pattern is closely related to the freshwater inflow,

and to the low water evaporation which increases the salt concentration in the water. The salinity levels are lower than those of Moroccan lakes, as reported by [31] at Hassan II lake tank, [32] at Hassan Dakhil lake, [33] at Mansour Eddahbi lake tank.





Complete Alkalimetric Title (CAT): According to the obtained results, the CAT varies between means of 87.98 mg/l registered in rainy period during 2017 and 108.47 mg/l recorded in 2018 in dry period.

Therefore the results do not exceed the Algerian standards of 500 mg/l [18]. The CAT findings of our raw water are much higher than those reported by [6] for the waters of the Foum El-Khanga dam, (Souk-Ahras, Algeria).

Samira GHEID, Sofia BAHROUN, Amina BENABDALLAH, Abdelhak GHEID, Evaluation of Mexa dam water quality in El Tarf region (extreme north-east Algeria), Food and Environment Safety, Volume XX, Issue 3 – 2021, pag. 262 – 273

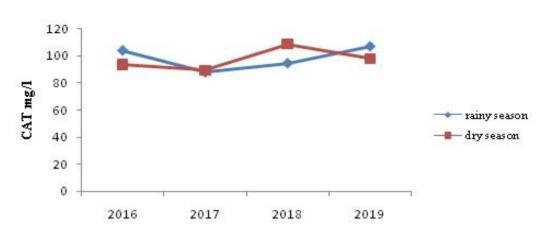


Fig. 7. Seasonal complete alkalimetric variation.

Major elements:

Calcium (Ca^{2+}): The obtained results of calcium content ranged from a minimal mean of 42.48mg/l in the rainy season in 2018 to a maximal mean of 59.95mg/l observed in 2016, for the dry season. The calcium concentration is lower, which means that these waters are less impacted

by the dissolution of carbonate and gypsum creations. In contrast to other researches, these concentrations are lower than those reported by [6] at the Foum El-Khanga dam (Algeria) and [23] at Bir M'chergua dam (Tunisia).

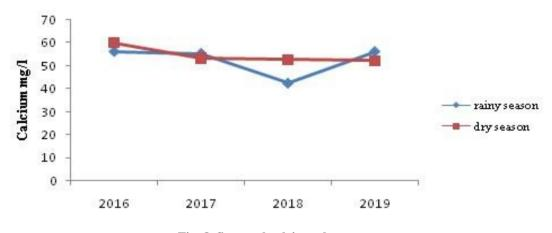


Fig. 8. Seasonal calcium changes.

The magnesium (Mg^{2+}) : According to these results, magnesium is the lowest major element in the dam water, among the other studied components. The magnesium

contents are generally lower than the norm, they vary between 13.6 mg/l and 5.47 mg/l. These contents turn out to be lower than those found by [6] at Foum El-Khanga dam (Algeria).

Samira GHEID, Sofia BAHROUN, Amina BENABDALLAH, Abdelhak GHEID, Evaluation of Mexa dam water quality in El Tarf region (extreme north-east Algeria), Food and Environment Safety, Volume XX, Issue 3 – 2021, pag. 262 – 273

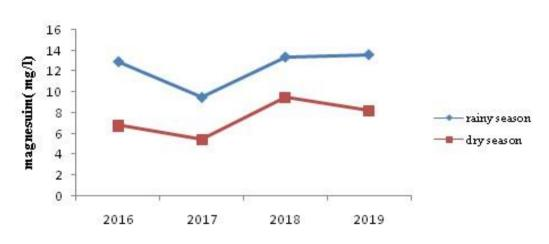


Fig. 9. Seasonal magnesium changes.

Bicarbonates (HCO₃): According to Figure 10, the bicarbonate concentrations analysis of the dam waters is about 132.38mg/l recorded in dry period and 92.39mg/l noted in rainy period in 2018.The concentrations show significant

variations indicating a heterogeneity of these bicarbonates sources. Similar bicarbonate contents were recorded in 2010 by [8]. Nevertheless, our results still lower than those reported by [24] of Bir M'chergua dam (Tunisia).

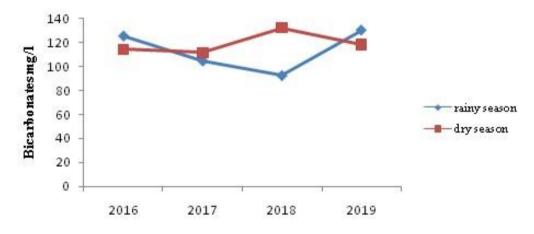


Fig. 10. Seasonal bicarbonates variation.

Chloride (**CI**): Based on the obtained results (Fig. 11), the chloride concentrations in the dam waters are mostly significant. In dry periods, they vary between 46.14 mg/l (2016) and 38.18mg/l (2017), While in the rainy ones, the fluctuation are between 47.13 mg/l (2016) and 35.45 mg/l (2019). We noticed that the chloride levels in the water of Mexa dam do not exceed the World Health Organization standard (250mg/l). These findings are in agreement with those reported by [31] at the Hassan II dam (Morocco). The origins of the chlorides in the waters are the Numidian clays, marls and clayey marls of Lutetian age [34]. On the other hand, [35] have mentioned that chloride ions, at a concentration higher than 250 mg/l affect the water flavor, which could lead to a water quality deterioration.

Samira GHEID, Sofia BAHROUN, Amina BENABDALLAH, Abdelhak GHEID, Evaluation of Mexa dam water quality in El Tarf region (extreme north-east Algeria), Food and Environment Safety, Volume XX, Issue 3 – 2021, pag. 262 – 273

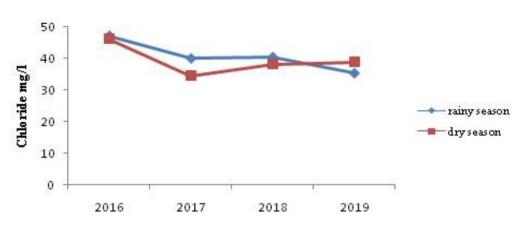


Fig. 11. Seasonal chloride changes.

Total iron Fe²⁺: The Figure 12 illustrates the concentration changes of iron ions in the Mexa dam waters, these contents are low, they vary between a mean of 0.13 mg/l (dry season 2016) to 0.51 mg/l (rainy season 2018). The presence of iron could be due to agricultural soil leaching and the local geological setting (ferromagnesian richness in the sediments) [36].

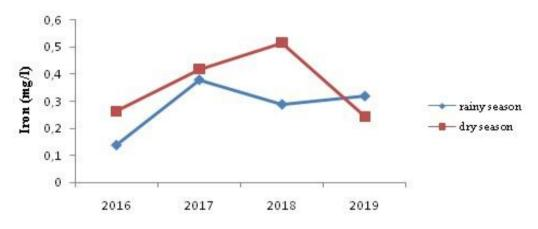


Fig. 12. Seasonal iron changes.

Seasonal changes in the water quality of the dam over four years:

According to the water quality data (Fig. 13), we note that Mexa dam waters are of medium quality for the majority of parameters, the pH of Mexa dam raw water exhibits a range of 7.20 to 8.03, which does not exceed the standard of potability, therefore reflecting a medium quality. These results are consistent with those previously reported in the same

study area [23-8] and in the dam of Foum El-Khanga (Souk Ahras, Algeria) [6].

The waters of this dam are charged in NH_4^+ and NO_2^- during 2016 and 2017, this elevation is due to the oxidation of nitrogenous organic matter and the extensive use of fertilizers as well as the inputs of pollutants from urban wastewater discharges and the eutrophication process [37].

The improvement of the water quality of this dam requires treatments, in order to reduce the content of NH_4^+ and NO_2^- [17].

In 2018-2019, we have an improvement of the water dam quality, this could be due to the rainfull period which lead to a high water dam level amongseasons.

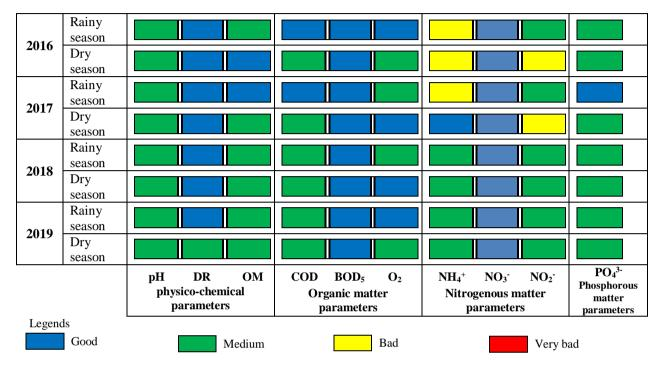


Fig. 13. Seasonal means quality sheet for Mexa dam water (2016-2019).

4. Conclusion

Water quality analyses of the Mexa dam reveal that the water is poorly mineralized, with high values of electrical conductivity (near 515 µS/Cm), calcium (59.95 mg/l), magnesium (13.6 mg/l),bicarbonate (132.38mg/l), chlorides (47.13 mg/l) and iron (0.51 mg/l). The chemical quality parameters are all lower than the WHO potability standards. The Mexa dam water quality records exhibit a medium quality for the majority of the studied parameters. The content of nitrogenous matter $(NH_4^+,$ NO_2) in the water is high during 2016 and 2017, this pollution is due to nitrogenous organic matter oxidation.

Therefore, in order to improve water quality and reduce these high levels of nutrients, it is necessary to consider the installation, in upstream, of small pretreatment stations.

5. Acknowledgement

The present work was supported by DGRSDT (General Directorate of Scientific Research and Technological Development-Algeria), from the Ministry Higher Education of and Scientific Research (MESRS). This research did not receive any specific grant from funding agencies in the public, commercial, or notfor-profit sectors.

6. References

[1]. DOVONON L., Chemical quality of groundwater in the municipality of Dassa-zoumé (Benin): Health impacts of non-standard fluoride levels and treatment trials with calcined bovine bone, PHD thesis, FAST, *University of Abomey-Calavi*, 2011, p. 206.

[2]. ATTOUI B., TOUMI N., MESSAOUIDI S., BENRABAH S., Degradation of water quality: The case of plain west of Annaba (northeast Algeria), No. 31, *Journal of Water and Land Development*, 2016, p. 3–10. DOI 10.1515/jwld-2016-0031.

[3]. ALLALGUA A., AYARI AT., BOUTMEDJET S., ZNATI N., KAOUACHI N., BOUALLEG C., BOUCENNA I., BENSOUILAH M., Physicochemical and bacteriological characterization of the raw and drinking waters of the Dam Ain Dalia (Souk-Ahras). 1st National Seminar on Health and Bio-Surveillance of Aquatic Ecosystems. *University of Souk Ahras*, Algeria, 2014, pp. 8.

[4]. PDARE. Master Plan for the Development of Water Resources, Summary report of the Cheliff hydrographic region, 2009, 266 pages.

[5]. DERDOUS O., DJEMILI L., BOUCHEHED H., TACHI S. E., A GIS based approach for the prediction of the dam break flood hazard – A case study of Zardezas reservoir "Skikda, Algeria", No. 27, *Journal of Water and Land Development*, 2015, p. 15–20. DOI 10.1515/jwld-2015- 0020.

[6]. ALLALGUA A., KAOUACHI N., BOUALEG C., AYARI A., Physico-Chemical Characterization Of The Water From The Foum El-Khanga Dam (Souk-Ahras Region, Algeria), Vol.13, No.12, *European Scientific Journal edition*, ISSN: 1857 – 7881 (Print) e - ISSN 1857-7431. April 2017.

[7]. ACHOUR S., Effect of chlorination, flocculation and adsorption processes on the evolution of organic and mineral compounds in natural waters, PhD thesis. Hydraulic Sciences, *University of Tizi-Ouzou*, Algeria, 2001, 231 p.

[8]. BAHROUN S., CHAIB W., The quality of surface waters of the dam reservoir Mexa, Northeast of Algeria, No. 34 (VII–IX): 11–19, *Journal of Water and Land Development*, 2017, PL ISSN 1429-7426.

[9]. OUELMOUHOUB S., Multi-use management and conservation of the forest heritage: Case of the subaeryes of El Kala National Park (Algeria). No. 78, Thesis of science CIHEAM-IAM Montpellier, France, 2005, p. 46-54.

[10]. SADOUNE A., Vulnerability and assessment of water resources in the extreme northeast of Algeria, MSc thesis. Faculty of Earth Sciences, University of Annaba 2012, pp. 99. [11]. SAADALI B., DERRADJI E.F., SABOUA T., REMITA R., ZAHI F., Impact of the anthropogenic activity on the degradation of the environment and water's quality: El Kala National Park (NorthEast of Algeria), No. 1, Vol. 30, Synthesis of Science and Technology, 2015, p. 66-75.

[12]. AELB. Loire Water Agency. Sample collection in the river. Sampling techniques for physicochemical analysis, ISBN 978-2-916869-00-1, Technical guide. Brittany, 2003, pp. 60.

[13]. AQUA-REF Guide to technical prescriptions for the physico-chemical monitoring of aquatic environments: Sampling in watercourses (waters and sediments) in continental environments, 2011, pp. 32.

[14]. RODIER J., Analysis of the water natural water, waste water, sea water, 8ème Edition, *Ed. Dunod*, Paris, 2006.

[15]. RODIER J., LEGUBE B., MERLET N. Water analysis, 9ème édition, *DUNOD* Paris, 2009, p. 1217, 1242, 1293, 1294, 1332.

[16]. TOUHARI., Study of the water quality in the north west of Algeria, PHD thesis, *National School of Hydraulics, Blida*, Algeria, 2015, Pp 80-118.

[17]. TOUHARI F., MEHAIGUENE M., MESSELMI H., Evolution of dam water quality in the Haut Cheliff basin, Vol 02, No 01, *SARGEN*, Janvier 2018, pp 41-57.

[18]. JORA., 2011. Executive Decree No. 11-125 of March 22, 2011 relating to the quality of water for human consumption, n° 18, *Official Journal of the Algerian Republic*, 23th march 2011.

[19]. MEHANNED S., CHAHLAOUI A., ZAID A., SAMIH M., CHAHBOUNE M. Typology of the physic-chemical quality of the waters of the dam Sidi Chahed-Morocco, *Sci.* 5 (5) 1633-1642, *J. Mater. Environ*, 2014.

[20]. GHAZALI D., ZAID A. Study of the physicochemical and bacteriological quality of the waters of the ain salama-jerri spring (region of meknes morocco), *Larhyss Journal*, ISSN 1112-3680, n° 12, Janvier 2013, pp. 25-36.

[21]. RODIER J., LEGUBE B., MERLET N., Coll., Water Analysis, 9th Edition, *Edition Dunod*, Paris, 2005, 1529p.

[22]. DIB I., The impact of agricultural and urban activity on the quality of groundwater in the Gadaine-Ain Yaghout plain (East of Algeria), master's thesis in hydraulics, hydro-technical construction and environment, *Faculty of Engineering Sciences, Hydraulics Department, Hadj Lakhdar University*, Batna, Algeria, 2009, 127 p.

[23]. HARRAT N., The quality of surface waters in eastern Algeria and their reactivity to chlorine, thesis of Magister, *University of Annaba*, Algeria, 2007.

[24]. ISMAIL Y., BENALAYA A., MCHABET M., Physico chemical Characterization of Waters of dam Bir M'chergua its Affluents (Tunisia), V International Congress on Renewable Energies and the Environment. Sousse, Tunisia, 2010, pp. 10.

[25]. HARRAT N., ACHOUR S., physico-chemical pollution of dams waters in the el Tarf region. Impact on chloration, n°8, *Larhyss Journal*, 2010, 47-54.

[26]. AHONON A., Assessment of the Physicochemical and Bacteriological Quality of Surface Water in the Mountainous Areas of South-West Togo: Case of the Canton of Lavie, International Master Thesis in Environment Water and Health, *Lome University*, 2011, 42 p.

[27]. JEMALI A., KEFATI A., Reuse of wastewater in Morocco. Water demand management forum, *Department of Development and Irrigation Management/ Madref/ Rabat*, Mars 2002.

[28]. DERWICH E., BENAABIDATE L., ZIAN A., SADKI O., BELGHITY D., Physico-chemical characterization of the waters of the alluvial aquifer of Haut Sebou downstream of its confluence with Oued Fes, *Larhyss Journal*, N° 08, 2010, 101-112.

[29]. GHAZALI, D., ZAID, A. Physico-chemical characterization of water from the AIN SALAMA-JERRI source (Meknes region), Volume 4, N° 120106, *Science Lib Editions Mersenne*, 2012, 13 p.

[30]. BELGHITI M. L., CHAHLAOUI A., BENGOUMI D., ELMOUSTAINE R., Study of the physicochemical and bacteriological quality of the groundwater of the plio-quaternary water table in the region of MEKNES (MOROCCO), n°14, *larhyss journal*, ISSN 1112-3680, 2013, pp. 21-36.

[31]. CHAHBOUNE M., CHAHLAOUI A., ZAID A., BEN MOUSSA A., Contribution to the physicochemical characterization of reservoir waters of Lake Hassan II dam, n° 14, *Larhyss Journal*, 2013, pp. 61.

[32]. OUHMIDOU M., CHAHLAOUI A., Physicochemical quality of the water from the Hassan Addakhil Errachidia-Morocco dam, Volume 5, N ° 130908, *Science Lib Editions Mersenne*, ISSN 2111-4706, 2013, 09-23.

[33]. SADANI M., OUAZZANI N., MANDI L., Impact of drought on changes in water quality in Lake Mansour Eddahbi (Ouarzazate, Morocco), vol. 17, n° 1, *Revue des sciences de l'eau Journal of Water Science*, 2004, p. 69-90.

[34]. BAHROUN S., Environmental rejection objectives for pollutants in the receiving environment and optimization of self-purifying power: Case of Wadi Kébir Est (northeast Algeria, PhD thesis. Faculty of Earth Sciences, University of Annaba, Algeria 2016, pp. 220.

[35]. ANDREWS J E., BRIMBLECOMBE P., JICKELLS TIM D., LISS PETER S., REID BRIAN., An Introduction to Environmental Chemistry, 2nd edn. *John Wiley & Sons*, ISBN1444312375, 9781444312379, 2009, 320 pages.

[36]. KAIMOUSSI A., Study of the variability of the accumulation of heavy metals in the different compartments (sediment, molluscs and algae) of the coast of the El Jadida region, 3rd cycle thesis, Chouaib Doukkali University, Faculty of Science. El Jadida. 1996, 147 p.

[37]. DE VILLERS J., SQUILBIN M., YOURASSOWSKY C., Physicochemical and chemical quality of surface water, Brussels Institute for Environmental Management, 2005.

[38]. WHO: World Health Organization. Water, Hygiene, And Sanitation Technical Sheets In Emergency Situations. Measuring Chlorine Levels in Water Supply Systems, 2004.