EARTH SCIENCES RESEARCH JOURNAL

Earth Sci. Res. J. Vol. 26, No. 2 (June, 2022): 173 - 182



Detecting Climatic and Hydrological Changes in Gaoyou Lake, Eastern China, Over the Last Millennium Using Pollen, Grain Size, and Lithology Records

Shuheng Li^{1,2*}, Wei Guo³, Na Gao¹, Jianfeng Du^{1,2}

1. School of Urban and Environmental Sciences, Northwest University, Xi'an 710127, China.

2. Shaanxi Key Laboratory of Earth Surface System and Environmental Carrying Capacity, Northwest University, Xi'an 710127, China.

3. Department of Environmental Sciences and Technology, Xi'an Jiaotong University, Xi'an 710049, China.

*Corresponding author. e-mail: lish@nwu.edu.cn

ABSTRACT:

Numerous lakes formed in the area where the Huai River and the Grand Canal converged during the historical period, and it played a substantial role in the evolution of the regional environment. Gaoyou Lake is a vital detention reservoir in the lower reaches of the Huai River. Variations in hydrology and basin-wide environmental changes were analyzed based on pollen assemblages, grain size data, and lithology from sediment cores collected at Gaoyou Lake. This study focused on variations in the hydrodynamic processes of Gaoyou Lake that were responses to changes in climate, regional hydrological events, and human activity. The high percentages of pollen from terrestrial herbs and results of principal component analysis suggested that the environment of eastern China was arid from AD 900 to 1300 and that this corresponded to the dry conditions of the Medieval Climate Anomaly. The subsequent period between AD 1300 and 1650 was more humid, as revealed by an increase in aquatic pollen and a decrease in grain size. A rise in xerophytic herb taxa (particularly Artemisia and Chenopodioideae) indicated that the climate became arid again from AD 1650 to 1850, during the Little Ice Age. The modern period (AD 1850 onwards) was characterized by another increase in moisture, as reflected by a decrease in herb pollen and grain sizes. The shifts in the course of the Yellow River in AD 1194 and AD 1855 were recorded by abrupt changes in lithology, sediment characteristics, and the percentages of alien pollen taxa. Intense human impacts were demonstrated by cereal-type pollen and an increase in pollen of other cultivated plants such as Cruciferae and Poaceae. This study provides a foundation for further analysis of the dynamic mechanisms between lake development, climate change, and the effects of significant river changes.

Keywords: paleoclimate; lake sediment; last millennium; pollen; Gaoyou Lake.

Detección de los cambios climáticos e hidrológicos en el último milenio del lago Gaoyou, al oriente de China, a través del polen, tamaño del grano y registros litológicos

RESUMEN

Varios lagos se formaron en el área donde convergen el río Huai y el Gran Canal durante el período histórico, lo que juega un rol importante en la evolución del entorno regional. El lago Gaoyou es un importante reservorio en los segmentos bajos del río Huai. En este trabajo se analizaron las variaciones en hidrología y los cambios ambientales de la cuenca amplia con base en los grupos de polen, tamaño del grano y litología de las muestras de sedimento recolectadas en el lago Gaoyou. Este trabajo se enfoca en las variaciones de los procesos hidrodinámicos del lago Gaoyou que fueron las respuestas a los cambios del clima, los eventos hidrológicos regionales, y la actividad humana. Los altos porcentajes de polen de las hierbas terrestres y los resultados de los análisis de componentes principales sugieren que el ambiente de la China oriental fue árido entre los años 900 a 1300 DC y esto se corresponde con las condiciones de seguía del Período Cálido Medieval. El período subsecuente entre 1300 y 1650 fue más húmedo, como se revela por un incremento en el polen acuático y en el decrecimiento del tamaño del grano. Un incremento en el taxón de las hierbas xerófitas (especialmente Artemisias y Chenopodioideaes) indica que el clima se tornó arido de nuevo entre 1650 y 1850, durante la Pequeña Edad de Hielo. El período moderno (de 1850 en adelante) se caracterizó por otro incremento en la húmedad, como se refleja en un decrecimiento del polen de hierbas y en los tamaños del grano. Los cambios en el curso del Río Amarillo entre 1194 y 1855 se registran por las variaciones abruptas en la litología, las características de los sedimentos y los porcentajes en los taxones de polen alienígena. Los impactos humanos intensos se demuestran con la ocurrencia de polen tipo cereal y un incremento en el polen de otras plantas cultivadas como las cruciferas y las poáceas. Este estudio presenta una base para análisis posteriores de los mecanismos dinámicos entre el desarrollo del lago, el cambio climático y los efectos de los mayores cambios de los ríos.

Palabras clave: paleoclimate; sedimentos de lagos; último milenio; polen; lago Gaoyou.

Record

Manuscript received: 18/10/2020 Accepted for publication: 07/06/2022

How to cite item:

Li, Guo, Gao, & Du. (2022). Detecting Climatic and Hydrological Changes in Gaoyou Lake, Eastern China, Over the Last Millennium Using Pollen-Grain Size and Lithology Records. *Earth Sciences Research Journal*, 26(2), 173-182. https://doi.org/10.15446/esrj.v26n2.68391

Introduction

The last millennium was a critical period for understanding environmental change because of the occurrence of major changes in climate, particularly during crucial periods such as the Medieval Climate Anomaly (MCA) (approximately AD 900-1300) (Soon *et al.*, 2003; Gao *et al.*, 2015; Peteet *et al.*, 2020) and the Little Ice Age (LIA) (approximately AD 1300-1850) (Mann *et al.*, 2009; Sun *et al.*, 2020). Hydroclimatic variability demonstrates significant regional differences divided by the summer monsoon boundary in China compared to increasing trends in temperature (Chen *et al.*, 2010; Chen *et al.*, 2015). Most researches analyzing the variability of moisture and precipitation in eastern China over the last 1000 years have been based on historical documents (Zheng and Wang, 2005; Zheng *et al.*, 2006).

Multi-proxy records from lake sediments are main sources of evidence for paleoenvironmental changes. Sedimentary lithology gives an overview about the compositional variability of the sediment records and the occurrence of unconformities. Palynological investigations of lacustrine sediments are useful tools for reconstructing past vegetation and hydrologic changes in lake ecosystems that were responses to variations in climate (Djamali *et al.*, 2009). However, reconstructing climate based solely on pollen analysis could be biased due to human influence (Li *et al.*, 2014). The sizes of lacustrine sediments grains are controlled primarily by water dynamics and sediment sources, which in turn are influenced by various factors such as local climate changes, regional hydrological transitions, and human activity (Lerman, 1978). Therefore, the environmental significance of variations in grain size is complex. The combined study of lithology, pollen assemblages and grain size has the potential to provide different yet complementary information about the paleoenvironment (Li *et al.*, 2009).

During the historical period, several lakes have developed in the area where the Huai River, the Yellow River, and the Jing-Hang Grand Canal converge. This vitally contributed to the water conservation, flood control, and social economy development. Multi-proxy limnologic studies of these lakes using different time scales revealed that the evolution of the regional environment was frequently affected by the interaction between the large rivers, which formed the remaining lacustrine deposits, creating important archives for use in the study of the regional hydrological and environmental evolution (He et al., 2005; Zhang et al., 1999; Xia et al., 1995; Chen et al., 2013). Located in the lower reaches of the Huai River and west of the Jing-Hang Grand Canal, Gaoyou Lake is the sixth largest fresh-water lake of China (Fig. 1). Early studies largely based on historical records show that Gaoyou Lake was comprised of lagoons during the Early Holocene (Ling, 2001). The area of Gaoyou Lake was diminished to a shallow bay approximately 8,000 BP, when sea transgression reached its shorelines. Interfluve land was present between the Gaoyou and Baoying counties until 6,000 BP. In the historical period, Gaoyou Lake was part of the waterways of the Yellow River and Huai River and served as the water resource to the Grand Canal. As a result, the evolution of Gaoyou Lake was closely linked with the large river system and regional climate changes in eastern China, which made it an ideal site for the study of the regional hydrological and environmental evolution. Researches during the modern period have studied the changes in the water area, biological characteristics, and water quality of Gaoyou Lake (Wei et al., 2017; Guan et al., 2019; Zhang et al., 2020). However, the paleoenvironmental studies of Gaoyou Lake sediments have not received adequate attention. Our research team combined grain size, magnetic susceptibility, and geochemical proxies in Gaoyou Lake sediments to infer regional climate fluctuations (Li et al., 2007; Li et al., 2015). Yet, biological proxies such as pollen, one of the most sensitive paleoenvironmental indicators, have not been studied. This study presents the first pollen records collected from Gaoyou Lake, as well as grain size and lithology analyses, to provide a better understanding of the lake evolution and to deduce regional climate changes during the last millennium. The exploration of the interaction between the lake development, climate changes, and large river effects will provide scientific basis for regional ecosystem protection and construction. The aims of this paper can be summarized as:

- 1. Reconstructing the climatic and hydrological changes of Gaoyou Lake during the last millennium (past 1,100 years),
- Detecting the evidence of human activities and historical events such as the course shifts of the Yellow River from the core sediments of Gaoyou Lake.

Study area

Gaoyou Lake $(32^{\circ}42')$ N– $33^{\circ}04'$ N, $119^{\circ}06'$ E– $119^{\circ}25'$ E) spans approximately 39 km from north to south and approximately 17.3 km from west to east. It covers a 674.7 km² area, with the lowest elevation at 3.3 m above sea level (a.s.l) and an average elevation of 4.4 m a.s.l of the lake bottom. It has an average water depth of 1.4 m and maximum depth of approximately 2.4 m (Wang and Dou, 1998). The average annual runoff into the lake is 2.2 × 1010 m³. Water from the Huai River contributes 95% of the total input for the south of the lake via the water way to the Yangtze River (Chen *et al.*, 2017). Several small creeks and streams–such as the Tonglong River, Xincun River, Baita River, Qinnan River, and Wangqiao River–also feed the lake (Fig. 1).

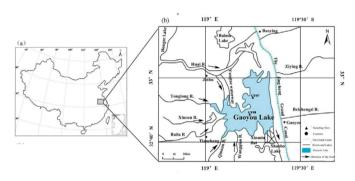


Figure 1. (a) Map showing the location of Gaoyou Lake in China. (b) The core sampling sites of Gaoyou Lake

The current catchment area has a northern subtropical monsoon climate, with an average annual temperature of 16.7°C and average annual precipitation of 1,029 mm according to the meteorological records at Gaoyou from 1981 to 2010 (Fig. 2). Precipitation during the monsoon season (June-September) accounts for 56.4% of the annual total. July (mean temperature of 27.2 °C) and January (2.8°C) are the warmest and the coldest month, respectively. The zonal vegetation in the catchment area is a mixed forest consisting of deciduous and evergreen broad-leaved trees. The current vegetation around Gaoyou Lake is mostly composed of farm and economic crops. Trees in the genera *Salix, Ulmus, Populus*, and *Paulownia* are commonly used in artificial cultivation (Wang and Yang, 1990). There are 38 genera of Planktonic algae in Gaoyou Lake, and these are dominated by Chlorophyta (40.0%), Cyanophyta (24.2%), and Bacillariophyta (13.64%) (Wei *et al.*, 2017).

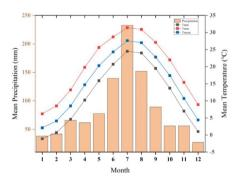


Figure 2. Meteorological observations of Gaoyou Lake (1981-2010). Data collected from the National Meteorological Information Center of China (http://data.cma.cn)

Materials and methods

Coring, dating and grain size

In November 2010, four cores (GY05, GY06, GY07, and GY08) were taken from Gaoyou Lake using a piston corer within a 2-m long and 80-mm diameter fitted steel coring tube. The cores were transported to the laboratory and stored at 4 °C. Each core was split, and the sediments were photographed

and described in detail. One half of each core was archived and the other half was used for analysis. In this study, we focused on the pollen, particle size and lithology analysis of samples from Core GY08 (158 cm long) collected from the central part of the lake (32°53'36"N, 119°21'6"E) in 1.78 m of water. The lithology of Core GY07 (32°55'6"N, 119°19'39"E), collected at a water depth of 1.8 m and located approximately 12 km from GY08 was described and the core was sampled for grain size and chronological control analysis.

Grain size analyses were completed for 186 samples from GY08 at 0.5cm interval along the top 30 cm, and 1-cm intervals between 30 and 158 cm. H_2O_2 and HCL were added to each sub-sample prior to analysis to remove organic and inorganic carbon. Then, the sediment was dissolved in a (NaPO₃)₆ solution for 24 h. Grain size distributions were determined by a laser particle size analyzer (Mastersizer 2000, Malvern Panalytical, United Kingdom). The grain size parameters were calculated using the Excel macro-program GRADISTAT (Blott and Pye, 2001), based on the following Equations S1 (Folk and Ward, 1957).

The age-depth model previously developed by Li *et al.* (2015) for the cores sampled at Gaoyou Lake was used for the study. In total, six calibrated accelerator mass spectrometry (AMS) ¹⁴C dates were presented in this study in two batches. Radiocarbon ages of four samples from Core GY 07 were determined at the Beta Analytic Radiocarbon Dating Laboratory in Miami, USA using AMS in 2013. Two samples (one from Core GY07 and one from Core GY08) were dated using the AMS system at the Xi'an Accelerator Mass Spectrometry Center, China, in 2020 (Table 1). The radiocarbon dates were calibrated using the software CALIB 6.0 and the INTCAL20 curve.

Table 1. Radiocarbon chronology from Gaoyou Lake sediments

Depth /cm	Core	Dated materials	δ ¹³ C (‰)	Calibrated ¹⁴ C age 2σ /a BP (AD)	Lab site	Lab no.
7	GY07	shells	-11.6	Modern	Miami	326289*
98	GY07	shells	-9.7	660-550 BP (AD 1280- 1400)	Miami	326291*
150	GY07	bulk sediments	-28.1	800-690 BP (AD 1160- 1260)	Miami	320812*
160	GY07	bulk sediments	-27.6	1060-1030 BP (AD 900-920)	Miami	320811*
84	GY07	shells	-6.8	670-630 BP (AD 1290- 1320)	Xi'an	XA50651
138	GY08	bulk sediments	-25.5	800-765 BP (AD 1155- 1185)	Xi'an	XA50652

The data of the samples with * were quoted from Li et al., 2015.

Pollen analysis

Pollen samples were collected at 5-cm interval. Therefore, 30 samples were obtained with approximately 150 pollen grains in each sample. The samples were processed following the standard HF technique (Fægri and Iversen, 1989). This involves treating 1-2 g of sediment with 10% HCL, 10% KOH, and 36% HF to remove carbonates, humid acids, and silicate, respectively. *Lycopodium* tablets were added to the samples to calculate the pollen concentrations. Pollen was counted and identified using an Olympus BX51 microscope at the Nanjing Institute of Geology and Paleontology, Chinese Academy of Sciences. Pollen percentage and concentration calculations were performed using the software TILIA 1.5.12. Only major pollen taxa with an occurrence frequency exceeding 2% in at least three samples were included in the numerical analyses and the pollen diagram. The CONISS program was used to divide the pollen diagram

by constrained minimum-variance cluster analysis based on percentages of pollen (Grimm, 1987).

PCA and DCA analysis

Principal component analysis (PCA) is considered a powerful data reduction technique that produces a visual scatterplot for the qualitative assessment of the resemblances and differences among samples (Ter Brakk, 1988; Jiang *et al.*, 2013; Geng *et al.*, 2019). To ordinate the pollen data from Core GY08 and detect patterns of vegetation development, detrended correspondence analysis (DCA) and PCA were conducted based on the square root transformed pollen percentage data using CANOCO 4.5. DCA was initially performed to estimate the underlying linearity of the data. The preliminary DCA yielded a gradient length of 1.176 (< 2.0) standard units, which indicates a possible linear response of pollen assemblages to environmental variables. Therefore, PCA was chosen to ordinate the pollen data for the Gaoyou Lake sediment cores. The pollen and spore data were reduced to a two-dimensional plot and the resulting data set was displayed as a plot for samples and taxa based on PCA.

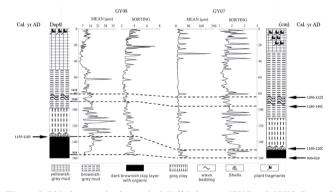


Figure 3. Lithology, grain size, and AMS ¹⁴C dates at GY07 and GY08. Data of GY07 were extracted from Li *et al.*, 2015

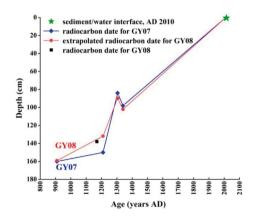


Figure 4. Age-depth model for the core GY08 and core GY07 from Gaoyou Lake sediments. Data of core GY07 were quoted from Li *et al.*, 2015

Results

Core lithology and chronology

The lithology of GY08 has obvious layers, which may resulted from the changing paleosedimentary environment, paleoclimate and different material components. The upper 50 cm of GY08 was composed of brown and grey mud, with plant remains at the top 0-15 cm. The 50-100 cm tier had a grey and brown mud layer, and had horizontal-wavy bedding at the 80-90 cm tier. The 100-137 cm tier was dark grey to grey clay with a lot of shells and other organic fragments at the bottom of the segment. The 137-158 cm tier was grayish black and dark brownish clay, containing rich brownish organic matter

Grain size

and humus. Figure 3 showed the obvious stratigraphic similarities between cores GY08 and GY07. Core GY07 consisted of brownish-grey mud, grey clay, and dark brownish clay. The core showed wave and horizontal bedding at 85 cm, contained plant fragments on the top segment, and contained abundant shells at 144-161 cm. Both cores had the dark organic layer at the bottom (137-158 cm at GY08, 144-161 cm at GY07), marked as a characteristic layer for corresponding relation between the two cores.

Li *et al.* (2015) presented an age-depth model of the sediment sequence that was based on four AMS radiocarbon dates obtained for GY07 in 2013 (Table 1). To establish a more accurate chronology, two more samples (one from each GY07 and GY08) were used to supplement that AMS dating in 2020. Here, the chronology of GY08 was developed by extrapolating the calibrated radiocarbon dates from GY07 to GY08, which was corroborated by the date at 138 cm in GY08 (Fig. 4). Core GY08 was formed in the 1,100 year period from AD 900 to 2010, at an average sedimentation rate of 0.15 cm/yr. The sedimentation rate was assumed to be related with the result of the course change of the Yellow River in AD 1194 which brought heavy sediment into Gaoyou Lake. The interpretation was also justified by the abrupt increasing of particle size and pollen concentration, as discussed in detail below.

The sediment sequence of GY08 was dominated by silt, which had a mean content of 84.5%. The remainder consisted of clay, fine sand, and medium and coarse sand-the latter two found in very small amounts. The grain size data showed a relatively stable median value and variable coarsest value. The sand fraction fluctuated greatly, varying between 0 and 40.7% at an average of 6.2%. The mean grain size of the sediment samples ranged from 4.4 to 37.2 μm, with an average of 12.5 μm. The value of sorting varied between 2.1 and 7.3, with a mean value of 3.6. The value of skewness changed from -0.5 to 0.6, averaging -0.1 while kurtosis oscillated between 2.3 and 0.8, with an average of 1.1(Table 2). The results indicate that the particle sorting was poor and finer relatively. The sediment distribution was asymmetric which shows that the samples may be combined from multiple sources. According to the results of the grain size analysis, suspended loads are the main component of sediments in Gaoyou Lake, whereas strong inflow occurred constantly. Figure 5 showed several obvious variations of most parameters at depths around 100-135 cm, 65 cm, and 20 cm indicating fluctuant sedimentary environment.

Table 2. The maximum (Max), minimum (Min) and average values of clay (%), silt (%), sand (%), mean (µm), sorting, skewness and kurtosis of GY08

Value	Clay (%)	Silt (%)	Sand (%)	Mean (µm)	Sorting	Skewness	Kurtosis
Max	23.0	96.0	40.7	37.2	7.3	0.6	2.3
Min	2.9	56.4	0	4.4	2.1	-0.5	0.8
Average	9.2	84.5	6.2	12.5	3.6	-0.1	1.1

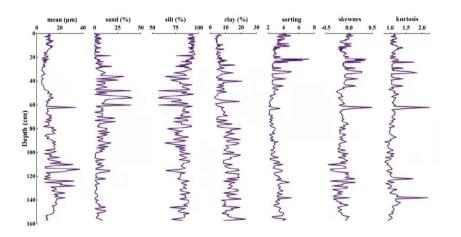
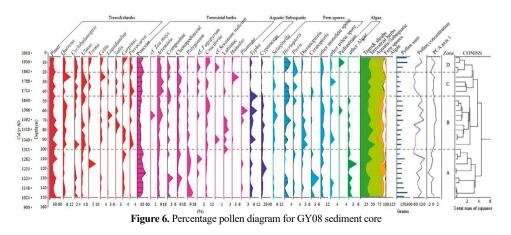


Figure 5. Mean (µm), clay (%), silt (%), sand (%), sorting, skewness and kurtosis of GY08, based on the grain-size data



Pollen record

A total of 96 pollen and spore taxa were identified. To interpret the pollen spectra, all pollen types were classified into five eco-groups according to the life form of their parent plants. These eco-groups included tree and shrub pollen (including *Pinus*, *Quercus*, *Cyclobalanopsis*, *Ulmus*, *Trema*, *Celtis*, *Liquidambar*, *Salix*, *Carpinus*, and *Pterocarya*); terrestrial herb pollen (including Poaceae, Asteraceae, Chenopodioideae, Cruciferae, *Artemisia*, *Polygonum*, *Fagopyrum*, *Plantago*, *Sesamum indicum*, and *Zea mays*); aquatic pollen (including *Typha* and Cyperaceae); fern spores (including *Selaginella*, *Hicriopteris*, *Pteris*, *Dicranopteris*, *Ceratopteris*); and algae (including *Pediastrum* and *Concentricystes*). The photographs of the main pollen, spores, and algae in core GY08 are presented in Figure S1. Overall, terrestrial herb and tree & shrub pollen were the dominant pollen types in the entire profile with an average percentage of 46.5% and 34.8%, respectively.

The pollen data are shown in Figure 6. Based on the changes of pollen types, percentages and concentrations of the major taxa, and CONISS results, the pollen spectra can be divided into four pollen assemblage zones. The lowest pollen zone (Phase A, 158-100 cm) is characterized by the lowest percentage of tree and shrub pollen with the average value of 31.2%. Out of the 27 trees and shrubs pollen taxa identified, only 14 taxa were present in Phase A including *Pinus, Quercus, Cyclobalanopsis*, and *Ulmus*. Terrestrial herb pollen dominated with an average percentage of 50.3% and consisted mainly of Chenopodioideae (4.12%) and *Artemisia* (3.45%). Among fern spores, *Ceratopteris* reached its highest percentage in this zone. Pollen concentrations ranged from 26 to 195 grains/drop, with an average concentration of 58.3 grains/drop.

Phase B (100-45 cm) was notable for a clear increase in pollen contents for most taxa. The contents of aquatic pollen (12.3%) and fern spores (11.0%) significantly increased compared to the entire core. Several pollen types first appeared in this zone, such as *Zea mays, Sesamum indicum, Liquidambar, Salix*, and *Pediastrum*. Herb decreases to 39.0%, but they were still the dominant pollen. Pollen concentrations varied from 27 to 176 grains/drop, with an average concentration of 57.9 grains/drop.

The remarkable characteristic of Phase C (45-20 cm) was the terrestrial herbs pollen percentages increase to their highest average value of 51.3% at the expense of the fern spore percentages (6.6%). *Pediastrum* disappeared in this zone. The percentage of Cyperaceae decreased to its minimum of 2%, while the percentages of *Artemisia* (10.4%) and Chenopodioideae (6.7%) increased to their peak values over the whole core. The average pollen concentration was at the lowest value.

Herbs were still the dominant pollen in Phase D (20-0 cm) with percentages slightly decreasing to 49.7% compared to Phase C. Tree and shrub pollen percentages increased to 37.3% with relatively high content of *Quercus* (2.7%), while the percentage of *Ulmus* dropped to 2%. The percentages of fern spores and algae both increased in comparison to Phase C, with the average values being 8.1% and 0.8%, respectively. The average pollen concentration increased to the highest value.

PCA analysis

The result showed that Cyperaceae, *Polygonum, Typha, Ceratopteris* and other algae adapting to wet environments tend to spread in the positive values of the first axis, while *Artemisia*, Chenopodioideae and Asteraceae–which prefer an arid environment–were distributed towards the opposite direction. This indicated that the first principal component mainly reflected the changes in humidity, with the samples on axis 1 showing positive values related to wet conditions and negative values related to dry conditions (Fig. 7).

Taxa such as *Dicranopteris*, Cruciferae, *Selaginella*, Labiatae, *Sesamum*, and *Pediastrum* were influenced strongly by human agricultural activity (Li *et al.*, 2008; Xie *et al.*, 2008). They were mainly distributed at positive values along the second axis, implying that the second axis may represent the intensity of human activity. The PCA of the pollen assemblages of the Luonan Basin also showed that the first axis reflected the variation in humidity and the second axis may relate to human activity (Zhang *et al.*, 2014).

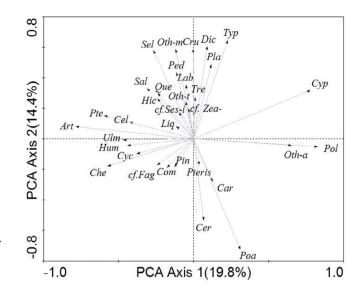


Figure 7. Results of PCA analysis in the pollen record of core GY08. Liq(Liquidambar); Hic(Hicriopteris); Sal(Salix); Que(Quercus); Sesi(Sesamum indicum); Oth-t(Other trilete spore); Oth-m(Other monolete spore); Sel(Selaginella); Ped(Pediastrum); Lab(Labiatae); Cru(Cruciferae); Dic(Dicranopteris); Typ(Typha); Pla(Plantago); Zea-(Zea mays); Tre(Trema); Cel(Celtis); Pte(Pterocarya); Art(Artemisia); Ulm(Ulmus); Hum(Humulus); Cyc(Cyclobalanopsis); Che(Chenopodioideae); Fag(Fagopyrum);

Com(Compositae); Pin(Pinus); Pteris(Pteris); Cer(Ceratopteris); Car(Carpinus); Poa(Poaceae); Oth-a(Other Algae); Pol(Polygonum); Cyp(Cyperaceae)

Discussion

Proxy interpretation and discussion

The assessment of lacustrine sediment lithology may provide a clue to reconstruct lake levels and infer environmental conditions. A highly variable local environment was suggested by rapidly changing lithology. In terms of sediment transport dynamics, the presence of coarse grains in the lithology may reflect climate change or results of mass movements (Kliem *et al.*, 2013). Moreover and most important, the sedimentation lithology offers the detection of flood deposits, which are marked by a high content of soil organic matter and appear as dark-brown layers that can be easily differentiated from the background (Simonneau *et al.*, 2013; Zhang *et al.*, 2015).

Particle size analysis has been used as a well utilized tool for reconstructing paleo-sedimentary environments based on grain size parameters such as mean diameter, sorting, skewness and kurtosis (Folk and ward, 1957; Folk, 1974; Sun et al., 2021). Grain size of the lacustrine sediment is related to hydraulic processes associated with transporting, sorting and deposition (Guo et al., 2021). The particle size chiefly depends on the hydrodynamic energy of the lake water, which is strongly linked to water level, energy of the input, and the source domains (Li et al., 2009). On one hand, grain size can be regarded as a lake level index that is sensitive to regional hydrological conditions. Previous studies (Chen et al., 2003) show that during wet periods, water levels rise and lakes expand. Hence, the distance between the lake shore and coring site would increase. It is more difficult for coarse particles to reach the core site, which leads to a decrease in grain size. Conversely, during dry periods, coarse sediments can more easily reach the coring site due to the diminished lake area. As a result, the mean value of particle size increases. On the other hand, transport ability of runoff was important factor that controls the grain size of sediment materials. The change of sediment source, intensity of erosion, human activities could affect the particle size by modifying the runoff transport. Thus, grain size has

been widely used in the studies to trace and separate material sources (Ghilardi et al., 2008; Jia et al., 2012; Sun et al., 2015).

Identification of the sources of the pollen types is essential for interpretation of the pollen signal and reconstruction of palaeovegetation. The evolution of Gaoyou Lake is affected by the interaction of the river-lake system, thus the pollen of the lacustrine sediments may have multiple sources. The waterborne pollen by the inflowing rivers may also make a substantial contribution to the pollen influx to the lake. Thus, pollen in alluvium originates from both the realm of the rivers and the lake itself. Former studies of alluvial pollen on the North China Plain demonstrated that most of the arboreal pollen which derived from mountain trees, such as Pinus, Picea, Quercus, Betula, Tilia and Castanea, were transported by rivers from the mountains to the plain. By contrast, the appearance of Salix. Ulmus, Populus and Ailanthus, which were treated as plain trees, may derived from the plain itself. Most of the nonarboreal pollen were derived from the plain around the lakes. High percentages of pinus pollen can be used as an indicator of flooding because the larger and heavier pollen grains were mostly deposited by flood. Artemisia and Chenopodioideae pollen percentages mainly have close relations with ecological regions (Xu et al., 2007). Cyperaceae pollen has a strong correlation with plant cover.

Vegetation and climate reconstruction using pollen records are often based on the presence and percentage abundance of selected indicator taxa (Herzschuh et al., 2009). Artemisia spp. and Chenopodioideae are widespread in temperate regions of the Northern Hemisphere. They are common in temperate steppes, meadows, and uplands especially in dry areas (Zhao et al., 2021). Thus, increases in their pollen percentages may indicate climate changes in more arid conditions. Pediastrum spp. is green algae common in freshwater and lives in shallow ponds, lakes, or small rivers. When Pediastrum increases, it suggests a warm and humid climate, or increased nutrients in the lake system (Tong et al., 2009). Pollen assemblages are the proxies commonly used in paleoclimate reconstruction to identify human influences on the environment. Detecting human impacts via pollen analysis is based not only on abrupt changes in pollen concentration and richness, but also by the occurrence of cereal-type and cropland weed pollen (Li et al., 2008). Cereal-type pollen has been used as an ideal indicator of human activity. The occurrence and increase of Cerealtype pollen such as rice, corn, and wheat in sediments is direct evidence of an agricultural area (Djamali et al., 2009). Poaceae pollen is ubiquitous and widely used as a paleoclimatic indicator for increased regional aridity. The duration and intensity of human occupation are also variables affecting the percentages of Poaceae pollen (Bush, 2002).

Lake evolution and environmental reconstruction

A synopsis of the interpretation of grain size and pollen combined with core lithology results in the following most probable scenario of the paleoenvironmental history of Gaoyou Lake.

During stage A (158-100 cm; AD 900-1300), the percentages of tree and shrub pollen were the lowest of all phases. Terrestrial herbs such as *Artemisia*, Asteraceae, and Chenopodioideae showed relatively higher percentages than the average values of the whole core, indicating a drier climate. In addition, the low humidity was implied by negative PCA-1 scores. The particle size data from Gaoyou Lake were characterized by marked fluctuations. Based on the principle of sediment sorting, the high and greatly changed coarse component suggested a low and fluctuating lake level. The synthesis of the proxies indicated low water level and unstable climate during the deposition of this layer. This relatively dry interval can be attributed to an arid situation in the southern part of eastern China during the MCA period. The results were in agreement with previous studies (Zheng *et al.*, 2006; Mann *et al.*, 2009). Ge *et al.* (2014) also found the dry period to occur during the Northern Song, Southern Song, and Yuan Dynasties (AD 960-1368) in eastern China.

The lithology of the bottom part of this layer consisted of dark brownish clay with a large amount of organic matter and humus. Previous studies demonstrated that the color of the alluvial sediments appeared brown, which is a notable characteristic thereof, and a layer with abundant biogenic debris is a signal of flood events (Sirocko *et al.*, 2013). According to historical documents, the Yellow River battered its banks and began to shift southward, encroaching the Huai River in AD 1128, due to human disturbance for military purposes (Xu, 1993). As a result, the Yellow River took over the lower channel of the Huai River heading for the Yellow Sea in AD 1194 (Fig. 8). Since then, a huge sediment load from the Yellow River has entered Gaoyou Lake. The change of material sources also led to the change of pollen concentration. Consistent with the result, Figure 5 and Figure 6 showed the increase in sand content and pollen concentration around AD 1200. Former researchers found that suspended sand increases the buoyancy of the river water. Due to the high sand content of the water from the Yellow River, it contains more pollen (Xu *et al.*, 1996).

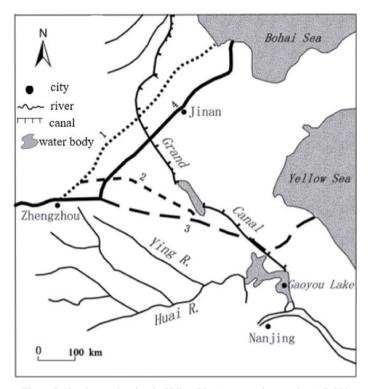


Figure 8. Sketch map showing the Yellow River's course changes since AD 900 (after Xu, 1993).

1. The channel after the major course change in AD 1048; 2. The channel after the major course change in AD 1194; 3. The channel after the major course change in AD 1494; 4. The channel after the major course change in AD 1855

Stage B (100-45 cm; AD 1300-1650) was separated from the previous zone by the clear increase in the proportion of aquatic pollen, accompanied by the decreasing value of mean particle size, both indicating that climate conditions were more humid. Positive PCA-1 denoted that the climate became wetter at this stage. It was consistent with previous studies that relatively warm and humid climate prevailed in North Jiangsu before the end of 16th century (Chen *et al.*, 1998). Historical documents recorded 91 heavy floods during the Yuan and Ming Dynasties (AD 1279-1643) (Yang and Wang, 1995).

The presence of Cereal-type pollen such as *Zea mays* (65 cm, around AD 1530) and *Sesamum indicum* (90 cm, around AD 1340) is important as it may mark the expansion of agricultural activities during this period. Productive American crops such as maize were introduced and popularized in China at the beginning of the sixteenth century, which was confirmed by the peak in maize pollen percentage at 65 cm (around AD 1530). The earliest recorded planting of maize in China can be found during AD 1511 in "Ying State Records", the neighboring Anhui Province. The record of maize cultivation in the Gaoyou Lake Basin first appeared in the "Xinghua County Annals" in AD 1559 (Zhang, 1990).

Few pine species are found in the modern vegetation of the lake basin. Consequently, *Pinus* pollen mainly should be an alien component transported to Gaoyou Lake. In this study area, fluvial flow is more capable than wind to transport large quantities of exotic pollen over long distances, especially for *Pinus* pollen because of its larger size. As a result, increase of *Pinus* spp. content suggested that the enhanced fluvial flow or the regional climate turned wet (Jiang *et al.*, 2013). The high *Pinus* percentage of this stage indicated a more exogenous input to the lake. Since AD 1194, the Yellow River has encroached the Huai River Basin. As a result, huge quantities of water with high sediment

load from the Yellow River have poured into the lower reaches of the Huai River, leading to a rapid expansion of Gaoyou Lake (Xu, 1993). Finally, the lake enlarged gradually and amalgamated to form the present Gaoyou Lake around AD 1600 (Liao, 1992).

Stage C (45-20 cm; AD 1650-1850) was marked by an upsurge in terrestrial herb taxa, especially dry-tolerant plants such as *Artemisia*, Asteraceae and Chenopodioideae. The negative PCA-1 scores, extreme low percentages of aquatics, and absence of algae indicated further drying during this stage that was apparently connected with the LIA. Previous research demonstrated that the LIA was characterized by a cold and dry climate throughout China from the late 16th century until the end of the 19th century, especially in the mid-seventeenth century (Zhu, 1973; Chen *et al.*, 1998).

The abrupt decrease of mean particle size and increase of sand content at 20 cm in the core (dated around AD 1860) was prominent in this stage. It coincided with the decrease in percentages of several types of tree pollen, such as *Quercus*, *Ulmus*, *Celtis*, and *Pinus*. This transition may be due to the northward shift of the Yellow River in AD 1855. Historical documents showed that the Yellow River broke its northern bank at Tongwaxiang and changed to a northeast course into the Bohai Sea in AD 1855 (Fig. 8), ending a 700-year long occupation of the Huai River (Xu, 1993). Thus, proportions of coarse particles dropped sharply. The reduced stream inflow may have led to the decreased percentage of exotic tree pollens.

Stage D (20-0 cm; AD 1850-2010) was separated from the preceding zone by the notably decreasing value of the mean particle size and the most positive PCA-1 scores, suggesting a more humid period. The decreased herb pollen percentages as well as the increased proportions of fern spores and algae also confirmed this inference. The anomalous warming over China in the 20th century is well known (Yang *et al.*, 2002). Previous studies also reported that moister conditions in China occurred since 1890 (Peng *et al.*, 2009).

The most conspicuous feature of this stage was the appreciable increase in anthropogenic herbs, such as *Fagopyrum* and *Sesamum indicum*, indicating intensified cereal cultivation. The high amounts of Poaceae and Cruciferae were also evidence of human disturbance (Li *et al.*, 2008). The rise of *Pediastrum* is interpreted to be related to increased nutrients in the lake. It is documented that lake reclamation in the Gaoyou Lake area started in 1857 (Wang and Yang-1990). In 1988, the area of Gaoyou Lake shrank by 25% compared to the 1950s. The population had almost doubled during the four decades from the 1950s to the 1990s (Li *et al.*, 2011). As a result, water quality has degraded since the 1990s with accelerated urbanization.

Conclusion

- This study indicated that the main component of the sediments in Core GY08 was silt. Terrestrial herbs were the dominant pollen in the entire profile of core GY08.
- 2. Pollen assemblages, sediment grain size and lithology of Core GY08 recorded four main phases in the climatic and hydrological changes of Gaoyou Lake over the last millennium. During AD 900-1300, the climate was dry, and Gaoyou Lake experienced a stage of low water levels. The lake began to expand under more humid conditions after AD 1300. Subsequently, the water levels dropped because of the dry climate during AD 1650-1850 in conjunction with the LIA. After AD 1850, a wet climate prevailed in the study area.
- 3. Major regional events such as course changes of the Yellow River during AD 1194 and AD 1855 were reflected in abrupt variations of sediment characteristics and the changing percentage of river-transported pollen from exotic plants. The first appearance of maize pollen during AD 1560 as well as the increase in pollen of plants associated with human activities in the modern era reflected a widespread human interference with the natural vegetation and an intense cultivation of the lake area.

Acknowledgements

The authors acknowledge the National Natural Science Foundation of China (40901101) for funding the research. We thank the reviewers for their valuable comments and suggestions. Dr. Yin Yong, Tang Wei, Li Yanjun and Li Haiqing are acknowledged for their assistance during field work and experimental measurements. We are grateful to Dr. Mao Mili for the support of pollen analysis. Thanks are also extended to Professor Yue Ming for help with plant taxonomy. The authors also would like to thank Wang Jiachuan and Yang Qi for their kind help in improving the figures.

References

- Blott, S. J., & Pye, K. (2001). GRADISTAT: a grain size distribution and statistics package of the analysis of unconsolidated sediments. *Earth Surface Processes and Landforms*, 26(11), 1237-1248. https://doi.org/10.1002/ esp.261.
- Bush, M. B. (2002). On the interpretation of fossil Poaceae pollen in the lowland humid neotropics. *Palaeogeography, Palaeoclimatology, Palaeoecology*, 177(s 1-2), 5-17. https://doi.org/10.1016/S0031-0182(01)00348-0.
- Chen, F. H., Chen, J. H., Holmes, J., Boomer, I., Austin, P., Gates, J. B., Wang, N. L., Brooks, S. J., & Zhang, J. W. (2010). Moisture changes over the last millennium in arid central Asia: a review, synthesis and comparison with monsoon region. *Quaternary Science Reviews*, 29(7-8), 1055-1068. https://doi.org/10.1016/j.quascirev.2010.01.005.
- Chen, J. H., Chen, F. H., Feng, S., Huang, W., Liu, J. B., & Zhou, A. F. (2015). Hydroclimatic changes in China and surroundings during the Medieval Climate Anomaly and Little Ice Age: spatial patterns and possible mechanisms. *Quaternary Science Reviews*, 107, 98-111. https://doi. org/10.1016/j.quascirev.2014.10.012.
- Chen, J. J., Jiang, T., & Xu, P. Z. (1998). Climatic changes during the last 2000 years in Jiangsu Province. *Scientia Geographica Sinica*, 18, 219-226. https://doi.org/10.13249/j.cnki.sgs.1998.03.219
- Chen, J. A., Wan, G. J., Zhang, F., David, D. Z., & Huang, R. G. (2003). Lacustrine sediments records of different time scales: a case study of sediment grain size. *Science in China (Series D)*, 33(6), 563-568. https://doi.org/10.3321/j.issn:1006-9267.2003.06.010.
- Chen Y. Y., Chen S. Y., Liu J. Z., Yao M., Sun W. B., & Zhang Q. (2013). Environmental evolution and hydrodynamic process of Dongping Lake in Shandong Province, China, over the past 150 years. *Environmental Earth Sciences*, 68, 69-75. https://doi.org/10.1007/s12665-012-1716-x.
- Chen, Y., Guan Y. Q., Miao J. Z., & Zhang, D. R. (2017). Determination of the ecological water-level and assuring degree in Gaoyou Lake, Northern Jiangsu with long-term hydrological alteration. *Journal of Lake Sciences*, 29(2), 398-408. https://doi.org/10.18307/2017.0216.
- Djamali, M., de Beaulieu, J. L., Andrieu-Ponel, V., Berberian, M., Miller, N. F., Gandouin, E., Lahijiani, H., Shah-Hosseini, M., Ponel, P., Salimian, M., & Guiter, F. (2009). A late Holocene pollen record from Lake Almalou in NW Iran: evidence for changing land-use in relation to some historical events during the last 3700 years. *Journal of Archaeological Science*, 36(7), 1364-1375. https://doi.org/10.1016/j.jas.2009.01.022.
- Faegri, K., Kaland, P. E., & Krzywinski, J. (1989). *Textbook of Pollen Analysis*. John Wiley & Sons, Chichester. https://doi.org/10.2307/3038005.
- Folk, R. L., & Ward, W. C. (1957). Brazos River Bar: A Study in the Signification of Grain Size Parameters. *Journal of Sedimentary Research*, 27 (1), 3-26. https://doi.org/10.1306/74D70646-2B21-11D7-8648000102C1865D.
- Gao, J. H., Xu, X. A., Jia, J. J., Kettner, A. J., Xing, F., Wang, Y. P., Yang, Y., Qi, S. H., Liao, F. Q., Li, J., Bai, F. L., Zou, X. Q., & Gao, S. (2015). A numerical investigation of freshwater and sediment discharge variations of Poyang Lake catchment, China over the last 1000 years. *The Holocene*, 25(9), 1470-1482. https://doi.org/10.1177/0959683615585843.
- Ge, Q. S., Fang, X. Q., & Zheng, J. Y. (2014). Learning from the historical impacts of climatic change in China. Advances in Earth Science, 29(1), 23-29. https://doi.org/10.11867/j.issn.1001-8166.2014.01-0023.
- Geng, R., Zhao, Y., Cui, Q., & Qin, F. (2019). Representation of modern pollen assemblages with respect to vegetation and climate in Northeast China.

Quaternary International, 532, 126-137. https://doi.org/10.1016/j. quaint.2019.11.003.

- Ghilardi, M., Kunesch, S., Styllas, M., & Fouache, E. (2008). Reconstruction of Mid-Holocene sedimentary environments in the central part of the Thessaloniki Plain (Greece), based on microfaunal identification, magnetic susceptibility and grain-size analyses. *Geomorphology*, 97(3-4), 617-630. https://doi.org/10.1016/j.geomorph.2007.09.007.
- Grimm, E. C. (1987). CONISS: A Fortran 77 program for stratigraphically constrained cluster analysis by the method of incremental sum of squares. *Computers & Geosciences*, 13(13), 13–35. https://doi. org/10.1016/0098-3004(87)90022-7.
- Guan, Y., Yu, G., Han, R., Xu, J., Huo, D., & Wang, Q. (2019). Changes in water area of Gaoyou Lake (including Shaobo Lake) and the influencing factors in the past 30 years. *Research of Environmental Sciences*, 32(12), 2057-2064. DOI: 10.13198/j.issn.1001-6929.2019.06.27
- Ming, G. D., Zhou, W. J., Wang H., Shu P. X, Cheng P., Liu T. B., & Zhou J. (2021). Grain size variation in two lakes from margin of Asian Summer Monsoon and its paleoclimate implications. *Palaeogeography, Palaeoclimatology, Palaeoecology*, 567, 110295. https://doi.org/10.1016/j. palaeo.2021.110295.
- He, C. H., Ding, H. Y., Zhang, Z. K., Shi, X. D., Li, S. H., & Mao, L. J. (2005). Grain-size characteristics and their environmental significance of Hongze Lake sediment. *Scientia Geographica Sinica*, 25(5), 590-596. https://doi. org/CNKI:SUN:DLKX.0.2005-05-012.
- Herzschuh, U., Kramer, A., Mischke, S., & Zhang, C. J. (2009). Quantitative climate and vegetation trends since the late glacial on the northeastern Tibetan Plateau deduced from Koucha Lake pollen spectra. *Quaternary Research*, 71(2), 162-171. https://doi.org/10.1016/j. yqres.2008.09.003.
- Jia, J. J., Gao, J. H., Liu, Y. F., Gao, S., & Yang Y. (2012). Environmental changes in Shamei Lagoon, Hainan Island, China: Interactions between natural processes and human activities. *Journal of Asian Earth Sciences*, 52, 158-168. https://doi.org/10.1016/j.jseaes.2012.03.008.
- Jiang, Q. F., Ji, J. F., Shen, J., Matsumoto, R., Tong, G. B., Qian, P., Ren, X. M., & Yan, D. Z. (2013). Holocene vegetational and climatic variation in westerly-dominated areas of Central Asia inferred from the Sayram Lake in northern Xinjiang, China. *China Earth Sciences*, 56(3), 339-353. https://doi.org/10.1007/s11430-012-4550-9.
- Kliem, P., Enters, D., Hahn, A., Ohlendorf, C., Lise-Pronovost, A., St-Onge, G., Wastegard, S., & Zolitschka, B. (2013). Lithology, radiocarbon chronology and sedimentological interpretation of the lacustrine record from Laguna Potrok Aike, southern Patagonia. *Quaternary Science Reviews*, 71, 54-69. https://doi.org/10.1016/j.quascirev.2012.07.019.
- Lerman, A. (1979). Lake: Chemistry, Geology, Physics. Science, 204(4395), 825-826. https://doi.org/10.1126/science.204.4395.825.
- Li, J. Y., Zhao, Y., Xu, Q. H., Zheng, Z., Lu, H. Y., Luo, Y. L., Li, Y. C, Li, C. H., & Seppa, H. (2014). Human influence as a potential source of bias in pollen-based quantitative climate reconstructions. *Quaternary Science Reviews*, 99(9), 112-121. https://doi.org/10.1016/j.quascirev.2014.06.005.
- Li, S. H., Fu, G. H., Guo, W., He, H. C., & Zhang, Z. K. (2007). Environmental changes during modern period from the record of Gaoyou Lake sediments, Jiangsu. *Journal of Geographical Sciences*, 17(1), 62-72. https:// doi.org/10.1007/s11442-007-0062-5.
- Li, S. H., Guo, W., & Mitchell, B. (2011). Evaluation of water quality and management of Hongze Lake and Gaoyou Lake along the Grand Canal in Eastern China. *Environmental monitoring and assessment*, 176(1-4), 373–384. https://doi.org/10.1007/s10661-010-1590-5.
- Li, S. H., Guo, W., Yin, Y., Jin, X. Y., & Tang, W. (2015). Environmental changes inferred from lacustrine sediments and historical literature: A record from Gaoyou Lake, eastern China. *Quaternary International*, 380, 350-357. https://doi.org/10.1016/j.quaint.2015.01.010.

- Li, Y., Wang, N., Morrill, C., Cheng, H. Y., Long, H., & Zhao, Q. (2009). Environmental change implied by the relationship between pollen assemblages and grain-size in N.W. Chinese lake sediments since the Late Glacial. *Review of Palaeobotany & Palynology*, 154(1-4), 54-64. https://doi. org/10.1016/j.revpalbo.2008.12.005.
- Li, Y. Y., Zhou, L. P., & Cui, H. T. (2008). Pollen indicators of human activity. *Chinese Science Bulletin*, 53(9), 1281-1293. https://doi.org/10.1007/s11434-008-0181-0.
- Liao, G. M. (1992). Formation and evolution of the Gaoyou Lake, Jiangsu Province. Acta Geographica Sinica, 47(2), 139–145. https://doi. org/10.11821/xb199202005.
- Ling, S. (2001). Palaeogeographic changes of the Lixiahe district since the Holocene. *Scientia Geographica Sinica*, 21(5), 474–479. https://doi.org/10.3969/j.issn.1000-0690.2001.05.017.
- Michael, M. E., Zhang, Z. H., Rutherford, S., Bradley, R. S., Hughes, M. K., Shindell, D., Ammann, C., Faluvegi, G., & Ni, F. (2009). Global signatures and dynamical origins of the little ice age and medieval climate anomaly. *Science*, 326(5957), 1256-1260. https://doi.org/10.1126/ science.1177303.
- Peng, Y. B., Xu, Y., & Jin, L. Y. (2009). Climate changes over eastern China during the last millennium in simulations and reconstructions. *Quaternary International*, 208(1-2), 11-18. https://doi.org/10.1016/j. quaint.2009.02.013.
- Peteet, D., Nichols, J., Pederson, D., Kenna, T., Chang, C., Newton, B., & Vincent, S. (2020). Climate and anthropogenic controls on blue carbon sequestration in Hudson River tidal marsh, Piermont, New York. *Environmental Research Letters*, 15(6), 065001. https://doi.org/10.1088/1748-9326/ab7a56.
- Simonneau, A., Chapron, E., Vanniere, B., Wirth, S. B., Gilli, A., Di Giovanni, C., Anselmetti, F. S., Desmet, M., & Magny, M. (2013). Mass-movement and flood-induced deposits in Lake Ledro, southern Alps, Italy: implications for Holocene palaeohydrology and natural hazards. *Climate of the Past*, 9(2), 825-840. https://doi.org/10.5194/cp-9-825-2013.
- Sirocko, F., Dietrich, S., Veres, D., Grootes, P. M., Schaber-Mohr, K., Seelos, K., Nadeau, M. J., Kromer, B., Rothacker, L., Rohner, M., Krbetschek, M., Appleby, P., Hambach, U., Rolf, C., Sudo, M., & Grim, S. (2013). Multi-proxy dating of Holocene maar lakes and Pleistocence dry maar sediments in the Eifel, Germany. *Quaternary Science Reviews*, 62(62), 56-76. https://doi.org/10.1016/j.quascirev.2012.09.011.
- Soon, W., Bahunas, S., Idso, C., Idso, S., & Legates, D. R. (2003). Reconstructing climatic and environmental changes of the past 1000 years: reappraisal. *Energy and Environment*, 14, 233-296. https://doi. org/10.1260/095830503765184619.
- Sun, L. Q., Liang, X., Ma, B., Li J., Zhang, X., Song, C., & Li, L. (2021). Characteristics of sedimentary environment since Quaternary in northern Jianghan Basin, China: Reconstruction of paleoenvironments. *Quaternary International*, 589, 12-24. https://doi.org/10.1016/j.quaint.2021.03.034.
- Sun, Z. Y., Li, G., & Yin, Y. (2015). The Yangtze River deposition in southern Yellow Sea during Marine Oxygen Isotope Stage 3 and its implications for sea-level changes. *Quaternary Research*, 83(1), 204-215. https://doi. org/10.1016/j.yqres.2014.08.008.
- Sun. Z., Yuan, K., Hou, X., Ji, K., Li, C., Wang, M., & Hou, J. (2020). Centennial-scale interplay between the Indian Summer Monsoon and the Westerlies revealed from Ngamring Co, southern Tibetan Plateau. *The Holocene*, 30(8), 1163-1173. https://doi. org/10.1177/0959683620913930.
- Ter Braak, C. J. F. (1988). CANOCO A Fortran Program for Canonical Community Ordination by [Partial] [Detrended] [Canonical] Correspondence analysis, principal components analysis and redundancy analysis, version 2.1. Agricultural Mathematics Group, Wageningen, The Netherlands.
- Tong, X. F., Xiao, X. Y., Yang, X. D., Wang, S. M., & Xiao, J. Y. (2009). Climatic changes and human activities revealed by pollen records in Lake Taibai,

Hubei Province, the middle and lower reaches of the Yangtze River region over the past 1500 years. *Journal of Lake Sciences*, 21(5), 732-740. https://doi.org/10.3321/j.issn:1003-5427.2009.05.019.

- Wang, H., & Yang, J. (1990). Annals of Gaoyou County. Nanjing: Jiangsu People's Press. p149.
- Wang, S., & Dou, H. (1998). Annals of lakes in China. Science Press, Beijing.
- Wei, W. X., Chen, R. M., Wang L. F., & Fu, L. X. (2017). Spatial distribution of crustacean zooplankton in a large river-connected lake related to trophic status and fish. *Journal of limnology*, 76(3), 546-554. https://doi. org/10.4081/jlimnol.2017.1622.
- Xia, W. L., Wang, Y. F., & Pan, H. X. (1995). Modern sedimentation rate dating and environmental implication of Nushan Lake. *Journal of Lake Science*, 7(4), 314-320. https://doi.org/CNKI:SUN:FLKX.0.1995-04-003.
- Xie, Y. Y., Li, C. A., Wang, Q. L., & Ying, H. F. (2008). Palynological records of early human activities in Holocene at Jiangling Area, Hubei Province. *Scientia Geographica Sinica*, 28(2), 276-281. https://doi.org/10.3969/j.issn.1000-0690.2008.02.026.
- Xu, J. X. (1993). A study of long term environmental effects of river regulation on the Yellow River of China in historical perspective. *Geografis*ka Annaler. Series A, Physical Geography, 75(3), 61-72. https://doi. org/10.2307/521025.
- Xu, Q. H., Li, Y. C., Yang, X. L., & Zheng, Z. H. (2007). Quantitative relationship between pollen and vegetation in northern China. *Science in China Series D: Earth Sciences*, 50(4), 582-599. https://doi.org/10.1007/ s11430-007-2044-y.
- Xu, Q., Yang, X., Chen, W., Meng, L., & Wang, Z. (1996). Alluvial pollen on the North China Plain. *Quaternary Researh*, 46, 270-280. https://doi. org/10.1006/qres.1996.0066.
- Yang, B., Brauning, A., Johnson, K. R., & Shi, Y. F. (2002). General characteristics of temperature variation in China during the last two millennia. *Geophysical Research Letters*, 29(9), 1324. https://doi.org/10.1029/ 2001GL014485.
- Yang, D., & Wang, Y. F. (1995). On change of geographic environment and flood damage along the Huaihe River Basin during the last 2000 years. *Journal* of Lake Science, 7(1), 1-7. https://doi.org/10.18307/1995.0101.

- Zhang, C., Zhou, A. F., Zhang, X. N., Wu, D., & Hao, S. T. (2015). Identification of Paleaoflood events by lacustrine archives and their links to climatic conditions. *Progress in Geography*, 34(7): 898-908. https://doi. org/10.18306/dlkxjz.2015.07.011.
- Zhang, L., Cheng, Y., Niu, Y., & Jiang, J. (2020). Analysis and prediction of eutrophication for advanced warning of the water quality concerns in Gaoyou Lake. *Water Supply*, 20(1), 186-196. https://doi.org/10.2166/ ws.2019.148.
- Zhang, W. C., Li, C. H., Lu, H. Y., Tian, X. H., Zhang, H. Y. Lei, F., & Tang, L. Y. (2014). Relationship between surface pollen assemblages and vegetation in Luonan Basin, eastern Qinling Mountains, central China. *Journal of Geographical Sciences*, 24(3), 427-455. https://doi.org/10.1007/ s11442-014-1098-y.
- Zhang, Y. H. (1990). The history of introduction and cultivation of ancient Chinese maize. Seed World, 40(12), 40. https://doi.org/ CNKI:SUN:SJZZ.0.1990-12-042.
- Zhang, Z. K., Wang, S. M., Shen, J., Wu, Y., Xia, W. L., & Zhang, Z. L. (1999). River channel changes recorded by lake sediments in Nansihu Lake, the lower reaches of the Yellow River. *Journal of Lake Sciences*, 11(3), 231-236. https://doi.org/10.18307/1999.0307.
- Zhao, Y. T., Miao, Y. F., Fang, Y. M., Li, Y., Lei, Y., Chen, X. M., Dong, W. M., & An, C. B. (2021). Investigation of factors affecting surface pollen assemblages in the Balikun Basin, central Asia: Implications for palaeoenvironmental reconstructions. *Ecological Indicators*, 123, 107332. https:// doi.org/10.1016/j.ecolind.2020.107332.
- Zheng, J. Y., Wang, W. C., Ge, Q. S., Man, Z., & Zhang, P. Y. (2006). Precipitation variability and extreme events in eastern China during the past 1500 years. *Terrestrial Atmospheric & Oceanic Sciences*, 17(3), 579-592. https://doi.org/10.3319/TAO.2006.17.3.579(A).
- Zheng, J. Y., & Wang, S. W. (2005). Assessment on climate change in China for the last 2000 years. *Journal of Geographical Sciences*, 60(1), 21-31. https://doi.org/10.3321/j.issn:0375-5444.2005.01.003.
- Zhu, K. Z. (1973). A preliminary study on the climatic fluctuations during the past 5000 years in China. Science Sinica, 16(2), 226-256.